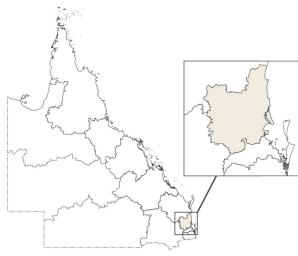


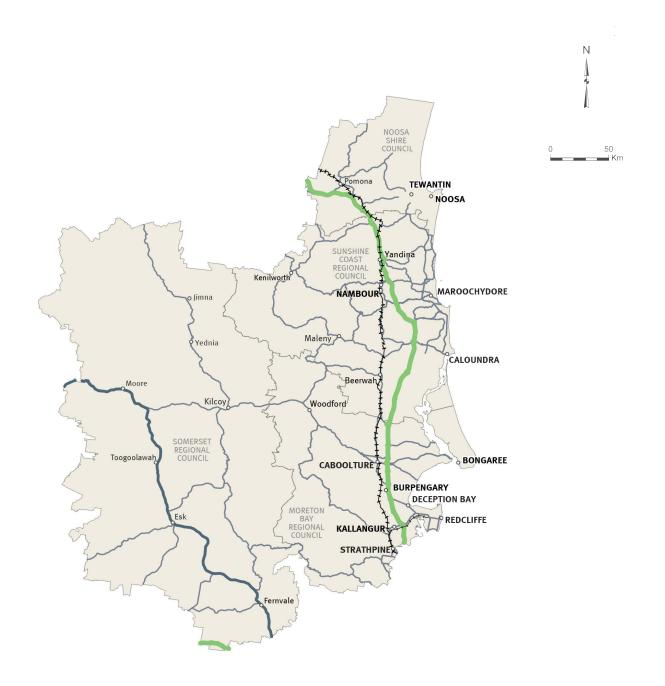
#### Maroochydore Office

12 First Avenue | Maroochydore | Qld 4558 PO Box 1600 | Maroochydore | Qld 4558 (07) 5451 7055 | sunshinecoast.office@tmr.qld.gov.au



#### Legend

National road network
State strategic road network
State regional and other district road
National rail network
Other railway
Local government boundary



Divider Image: Southbound on Morayfield Road at the Caboolture River Bridge, construction of a new two lane bridge, jointly funded by the Australian Government and Queensland Government.
© 2016 Department of Transport and Main Roads, the Queensland Government.

## **North Coast**

### **Overview**

The North Coast District covers an area of about 10,546km<sup>2</sup>; or around 0.6% of Queensland<sup>1</sup>. This area extends from Noosa in the north of the district, to Fernvale in the south and from Bribie Island in the east to west of Fsk.

The district has an estimated residential population of about 790,543 or around 16.5% of Queensland's total population<sup>1</sup>.

The district looks after about 1,237km of other statecontrolled roads and about 129km of the National Land Transport Network.

## District program highlights

In 2016-17 we completed:

- Construction of the Redcliffe Peninsula Rail Line, a dual-track passenger rail line from Petrie Station to Kippa-Ring Station, jointly funded by the Australian Government, Queensland Government and Moreton Bay Regional Council.
- Duplication of the Bruce Highway (Cooroy to Curra)
   Section A project from the Cooroy Southern Interchange to Sankeys Road, jointly funded by the Australian Government and Queensland Government.
- 1 Queensland Government Statistician's Office (Queensland Treasury) Queensland Regional Profiles. www.qgso.qld.gov.au (retrieved 9 March 2017).

- Construction of a new southbound bridge over the Caboolture River on Morayfield Road, jointly funded by the Australian Government and Queensland Government.
- Upgrading of four roundabouts on Kawana Way, and additional lanes at Kawana Way Link Road (Caloundra-Mooloolaba Road) and Kawana Way, to improve access to the Sunshine Coast University Hospital.
- Construction of Stage 2 of the Kawana Bus Station to provide a northbound platform and sheltered waiting area on the western side of Nicklin Way, adjacent to Kawana Shoppingworld.
- Rehabilitation and widening on the D'Aguilar Highway (Kilcoy-Yarraman), at the Esk-Kilcoy Road and Showground Road intersection, funded by the Australian Government's Black Spot Programme.
- Improvements at Leitchs Road in Albany Creek to extend the length of the existing right turn lane, and to modify existing signal phasing and upgrade signal hardware.
- Intersection improvements on Maroochydore-Noosa Road (David Low Way), north of Marcoola.
- Intersection improvements on Caboolture-Bribie Island Road at the Lee Road and Peel Road intersection, and at the Bribie Island Road and Aylward Road intersection.
- Variable speed limit signage operations on the Sunshine Motorway eastbound, between Sippy Downs Interchange and Kawana Way.
- Installation of traffic signals at the Steve Irwin Way intersections with Bowen Road and Reed Street at Glass House Mountains.

- Installation of wire rope safety barriers on the Bruce Highway between the Pine River Bridge and Anzac Avenue overpass, jointly funded by the Australian Government and Oueensland Government.
- Construction of cycle lane improvements on Maroochydore-Noosa Road (David Low Way), between Mudjimba Esplanade and Boardwalk Boulevard.
- Construction to extend the Yandina-Coolum Road
  B-double route between the Sunshine Motorway and
  Corbould Road through to Quanda Road, allowing heavy
  vehicles to safely access and egress industrial estates in
  this area.
- Miscellaneous safety improvements on D'Aguilar
   Highway between Caboolture and Kilcoy near Woodford,
   funded by the Australian Government.

#### In 2017-18 we will:

- Complete construction of the Boundary Road Interchange upgrade on the Bruce Highway at Narangba, jointly funded by the Australian Government and Oueensland Government.
- Continue widening the Bruce Highway, from four to six lanes, between Caloundra Road and the Sunshine Motorway, and upgrading interchanges at Caloundra Road and Sunshine Motorway, jointly funded by the Australian Government and Queensland Government.
- Continue intersection upgrades near the Sunshine Coast University Hospital on Nicklin Way and Kawana Way.

- Complete converting the existing Rothwell roundabout at Redcliffe Road (Anzac Avenue) and Deception Bay Road to a signalised intersection, jointly funded by the Australian Government, Queensland Government and Moreton Bay Regional Council.
- Continue safety improvements on the D'Aguilar Highway between Caboolture and Kilcoy.
- Complete asphalt resurfacing on all six lanes of Anzac Avenue between the Hercules Road and Gynther Road intersections, and install dedicated cycle lanes along the outer road shoulders.
- Continue construction of cycling facilities along David Low Way, between Warran Road and Williams Street.
- Commence improvement of the Tallegalla Road and Lowood-Minden Road intersection on the Warrego Highway.

## **Future plans**

We are continuing to plan for the future transport requirements of residents in the North Coast District.

In 2017-18 we plan to:

- Continue planning for road and public transport enhancements around major urban developments across the district.
- Continue planning to identify potential alignments for new arterial roads across the Pine River.
- Continue planning for safety, capacity and flood immunity improvements to the Bruce Highway between the Pine River and Caloundra Road Interchange.

- Continue planning for safety and capacity enhancements along the Bruce Highway, between the Sunshine Motorway and Maroochydore Road.
- Complete planning and a staging strategy for the upgrade of the Maroochydore Road and Mons Road interchanges on the Bruce Highway at Forest Glen.
- Undertake planning to develop intersection upgrades for key traffic pinch-points throughout the district.
- Develop upgrade options and a staging strategy for Maroochydore Road intersections at Kunda Park, and for Kawana Arterial.

# **National Network**

						Contri	butions	Estimated	Approved		Indicative		
Local government	Investment ID (a)	Commonwealth number	Investment name/Location	Location description	Indicative total cost	Australian Government	Queensland Government / Other	expenditure to 30 June 2017	2017-18	2018-19	2019-20 to 2020-21	Beyond	Work description
					\$'000	\$'000	\$'000	\$'000	\$'000	\$'000	\$'000	\$'000	
Moreton Bay Regional	13117	051578-13QLD-NP	Bruce Highway (Brisbane - Gympie)	Pine River - Caloundra Road interchange (Sections : o - 59.84km)	1,400	1,120	280	1,100	300				Undertake transport project planning
	13366	051578-13QLD-NP	Bruce Highway (Brisbane - Gympie)	Pine River - Caboolture (Sections : 0 - 23.27km)	3,600	2,880	720	2,000	1,600				Undertake transport project planning
	12493	051574-13QLD-NP	Bruce Highway (Brisbane - Gympie)	Sections : 24.10 - 27.97km	15,690	12,552	3,138	4,690	11,000				Install barrier/s
	481355 <sup>(2)</sup>		Bruce Highway (Brisbane - Gympie)	Pine River - Caloundra Road Interchange (23.89 - 34.86km)	662,500	530,000	132,500		5,000	25,000	346,250	286,250	Construct additional lane/s
	482286		Bruce Highway (Brisbane - Gympie)	Deception Bay Road (13.00 - 14.00km)	150,000	120,000	30,000		2,000	6,000	94,500	47,500	Construct interchange
	11384	054715-14QLD-NP	Bruce Highway (Brisbane - Gympie)	Boundary Road (9.73 - 10.20km)	100,375	80,300	20,075	54,555	10,000	2,000	33,820		Construct interchange
Subtotal: Moreton	Bay Regional								29,900	33,000	474,570		
Somerset Regional	11705		Warrego Highway (Ipswich - Toowoomba)	Tallegalla Road / Lowood - Minden Road (30.40 - 31.70km)	10,000		10,000	1,853	5,147	2,000	1,000		Improve intersection/s
	454721		Warrego Highway Minden interchange planning	30.00 - 32.00km	450		450		100	350			Undertake transport project planning
Subtotal: Somerse	et Regional								5,247	2,350	1,000		
Sunshine Coast Regional	12873	051574-13QLD-NP	Bruce Highway (Brisbane - Gympie)	Sections : 41.30 - 49.17km and 51.70 - 58.50km	12,590	10,072	2,518	100	12,490				Install barrier/s
	13237	051574-13QLD-NP	Bruce Highway (Brisbane - Gympie)	Sections: 81.50 - 94.30km	12,910	10,328	2,582	100	170	12,640			Install barrier/s
	13365	051574-13QLD-NP	Bruce Highway (Brisbane - Gympie)	Sections : 29.99 - 43.10km	9,250	7,400	1,850	100	9,150				Install barrier/s
	12494	051574-13QLD-NP	Bruce Highway (Brisbane - Gympie)	Sections : 67.30 - 84.02km	11,030	8,824	2,206	100	230	10,700			Install barrier/s
	234413	063266-15QLD-NP	Bruce Highway (Brisbane - Gympie)	Maroochydore Road	186,500	149,200	37,300	1,900	1,795	10,000	80,768	92,038	Improve interchange/s
	247455	063266-15QLD-NP	Bruce Highway (Brisbane - Gympie)	Sunshine Motorway - Maroochydore Road	500	400	100	200	300				Undertake transport project planning
	12677	048992-13QLD-NP	Bruce Highway (Brisbane - Gympie)	Caloundra Road - Sunshine Motorway	929,250	743,400	185,850	79,968	120,000	150,000	579,282		Widen to six lanes
Subtotal: Sunshine	e Coast Regional								144,135	183,340	660,050		
Various local governments	371378		Bruce Highway (Brisbane - Gympie)	o - 59.84km	105,000	84,000	21,000		5,000	10,000	90,000		Install, improve or replace ITS hardware and field devices
	13004	051578-13QLD-NP	Bruce Highway (Brisbane - Gympie), Caboolture to Caloundra Road planning	Caboolture - Caloundra Road interchange (Sections : 23.27 - 59.84km)	3,000	2,400	600	1,360	1,640				Undertake transport project planning
	12748	051574-13QLD-NP	Bruce Highway (Brisbane - Gympie), sections, install barriers	Sections : 94.40 - 124.00km	11,050	8,840	2,210			8,550	2,500		Install barrier/s
Subtotal Various I	local governments								6,640	18,550	92,500		

						Contril	outions	Estimated	Approved		Indicative		
Local government	Investment ID (1)	Commonwealth number	Investment name/Location	Location description	Indicative total cost	Australian Government	Queensland Government / Other	expenditure to 30 June 2017	2017-18	2018-19	2019-20 to 2020-21	Beyond	Work description
					\$'000	\$'000	\$'000	\$'000	\$'000	\$'000	\$'000	\$'000	
Other works			Construction Works			108,146	75,213		690	23,024	159,645		
			Corridor and Minor Safety Enhancements			1,347	350		1,657	40			
			Corridor, Roadway and Structures Manag	ement			32		32				
			Programmed Maintenance			15,527			3,359	4,056	8,112		
			Rehabilitation			16,837	2,100		6,136	4,283	8,518		
			Routine Maintenance			16,910			3,985	4,297	8,628		
			Traffic Management Enhancements			2,731	2,731				5,462		
			Traffic Operations			6,240			1,560	1,560	3,120		
Subtotal: Other wo	orks								17,419	37,260	193,485		
Total: North Coast	National Network								203,340	274,499	1,421,605		
Australian Government contributions									159,266	220,228	1,102,391		
Queensland Gover	Queensland Government and Other contributions								44,074	54,271	319,214		
Total : Contribution	ns								203,340	274,499	1,421,605		

## **Endnotes**

- (1) For other Australian Government funded projects, see Statewide commitments section or the relevant district's National Network, State Network and Local Network tables.
- (2) Final scope of works is subject to further planning.



Page intentionally blank

# **State Network**

						Estimated	Appro	ved <sup>(3)</sup>	Indicat	ive <sup>(4)</sup>	
Local government	Investment ID (a)	Category (2)	Investment name/Location	Location description	Indicative total cost	expenditure to 30 June 2017	2017-18	2018-19	2019-20 to 2020- 21	Beyond	Work description
					\$'000	\$'000	\$'000	\$'000	\$'000	\$'000	
Moreton Bay Regional	235711	TRI	Anzac Avenue Bus Stop Upgrade	Near Peninsula Fair Shopping Centre	666	200	360	106			Construct or upgrade bus station/s
	10588	cw	Anzac Avenue Cycleway	Rothwell Park roundabout - Settlement Cove	2,055	905	895	255			Construct cycleway/s
	10920 <sup>(5)</sup>	LRRS	Beerburrum Road	Pumicestone Road intersection	2,330	200	1,700	430			Improve traffic signals
	10772	LRRS	Brighton - Redcliffe Road	Oxley Avenue / Caroline Street	1,783	204	1,161	418			Improve intersection/s
	321303	LRRS	Brighton - Redcliffe Road	3.39 - 3.41km	690		60	630			Upgrade pedestrian facilities
	10797	LRRS	Brisbane - Woodford Road	Sections: 0 - 60.65km	2,000	900	1,000	100			Replace/upgrade guardrail section/s and end/s
	11148(5)	LRRS	Brisbane - Woodford Road	Gympie Road / Dixon Street	3,000	175	1,775	1,050			Improve intersection/s
	10846	MBI	Burpengary (Uhlmann Road) Boating Facility	South bank of Caboolture River	1,120	20	1,100				Construct/upgrade boating infrastructure
	10493(5)	LRRS	Burpengary Service Road (West side of Bruce Highway)	Morayfield Road / Coutts Drive	560	103	377	80			Improve intersection/s
	489249	LRRS	Caboolture - Bribie Island Road	Old Toorbul Point Road and Bribie Island Road	10,400			500	9,900		Install traffic signals
	490481	LRRS	Caboolture - Bribie Island Road	1.75 - 6.00km	3,000		500	2,500			Undertake transport project planning
	10641(5)	LRRS	Caboolture - Bribie Island Road	15.11 - 15.62km	797	60	640	97			Improve intersection/s
	10762(5)	LRRS	Caboolture - Bribie Island Road	Aylward Road	2,330	2,068	12	250			Improve intersection/s
	10763(5)	LRRS	Caboolture - Bribie Island Road	16.95 - 17.50km	755	9	50	646	50		Improve intersection/s
	424161	LRRS	Caboolture Connection Road	o - 8.24km	7,555	100	2,561	2,561	2,333		Improve intersection/s
	11051 <sup>(5)</sup>	LRRS	Deception Bay Road	Park Road / Lipscombe Road	2,174	1,401	200	573			Improve intersection/s
	10913	SR	Everton Park - Albany Creek Road	Old Northern Road / Explorer Drive	1,100	100	900	100			Improve intersection/s
	10889	TRI	Morayfield Bus Station	Leda Boulevard	4,731	2,216	1,185	1,330			Construct or upgrade bus station/s
	QR01	HR	Morayfield Station Upgrade	Morayfield	15,000	705	3,350	7,525	3,420		Upgrade the station
	415095	MM	Moreton Bay Regional Model Development	Various locations	512	162	200	150			Modelling
	467555	SR	North South Urban Arterial (NSUA)	Various locations	1,500			1,500			Undertake transport project planning
	10808(6)	LRRS	Pumicestone Road	2.07 - 2.53km	1,970	855	815	300			Realign traffic lanes
	103578	LRRS	Redcliffe Road	11.22 - 13.52km	3,000		3,000				Apply asphalt resurfacing (<75mm)
	122403 <sup>(7)</sup>	SN	Redcliffe Road	Rothwell roundabout (10.20 - 10.90km)	34,070	32,386	914	770			Improve intersection/s
	489308	LRRS	Redcliffe Road	Anzac Avenue / Gympie Road / Brisbane-Woodford Road intersection (Petrie Roundabout)	7,500			500	7,000		Undertake transport project planning
	11230 <sup>(5)</sup>	LRRS	Strathpine - Samford Road	Eatons Crossing Road / Bunya Road	470	415	31	24			Improve intersection/s
	10870	SN	Strathpine East Arterial planning	Various locations	1,284	714	320	250			Undertake transport project planning
Subtotal: Moreton	otal: Moreton Bay Regional								22,703		


						Estimated	Appro	ved <sup>(3)</sup>	Indicat	tive <sup>(4)</sup>	
Local government	Investment ID (a)	Category (2)	Investment name/Location	Location description	Indicative total cost	expenditure to 30 June 2017	2017-18	2018-19	2019-20 to 2020- 21	Beyond	Work description
					\$'000	\$'000	\$'000	\$'000	\$'000	\$'000	
Noosa Shire	13289	SN	Beckmans Road	Tewantin	422	192	210	20			Undertake transport project planning
	13262 <sup>(5)</sup>	SR	Cooroy Connection Road	Tulip Street	261	50			211		Improve intersection/s
	414788	MM	Cooroy Connection Road Link Study and Corridor Protection	o - 1.96km	400	52	248	100			Link planning
	12687	LRRS	Kin Kin Road	25.78 - 54.65km	1,000	200	700	100			Provide roadside barrier management facilities
Subtotal: Noosa S	hire						1,158	220	211		
Somerset Regional	12065	SS	Brisbane Valley Highway (Ipswich - Harlin)	Sections: 0 - 89.19km	960	100	800	60			Improve channelisation
	199888(8)	SR	D'Aguilar Highway (Caboolture - Kilcoy)	24.10 - 25.40km	4,700	309	3,700	691			Seal to provide overtaking opportunity
	10941(5)	SR	D'Aguilar Highway (Caboolture - Kilcoy)	21.60 - 22.27km	1,555	120	1,075	360			Improve intersection/s
	11049 <sup>(5)</sup>	SR	D'Aguilar Highway (Caboolture - Kilcoy)	26.10 - 26.66km	764	59	504	201			Install pedestrian refuge/s
	11675 <sup>(6)</sup>	SR	D'Aguilar Highway (Caboolture - Kilcoy)	Mary Smokes Road (38.90 - 39.10km)	352	255	97				Improve intersection/s
	115240	SR	D'Aguilar Highway (Kilcoy - Yarraman)	Sections : 6.00 - 12.00km	500	400	100				Relocate hazardous objects close to road/s
	415094	MM	D'Aguilar Highway Link Study	7.47 - 29.9km	650	100	300	250			Link planning
	291046	LRRS	Forest Hill - Fernvale Road	29.40 - 30.47km and 31.06 - 31.54km	2,100	30	2,070				Rehabilitate pavement
Subtotal: Somerse	et Regional						8,646	1,562			
Sunshine Coast Regional	404935	LRRS	Beerburrum Road	King John Creek (3.81 - 3.83km)	300	50	250				Replace bridge/s
	12681(5)	SR	Caloundra Road	Ridgewood Road	105	10	95				Improve intersection/s
	414861	MM	Caloundra Road - Nicklin Way intersection upgrade planning	Various locations	500	100	250	150			Undertake transport project planning
	12051	CW	David Low Way Cycle Facility	Keith Royal Drive - Broadwalk Boulevard	3,658	1,500	620	1,538			Construct cycleway/s
	12419	CW	David Low Way Cycle Facility	Runway Drive - Keith Royal Drive	1,656	601	100	50	905		Construct cycleway/s
	11916	CW	David Low Way Cycle Facility	Warran Road - Andrew Street	299			299			Construct cycleway/s
	11550	CW	David Low Way Cycle Facility	Godfreys Avenue - Sunshine Motorway	880	149	550	181			Construct cycleway/s
	316312	SR	Emu Mountain Road (Tewantin Bypass)	Various locations	600		50	550			Install, upgrade or replace roadside delineation
	291252	SR	Eumundi - Kenilworth Road	24.20 - 25.40km	2,100	40	2,060				Rehabilitate pavement
	415027	SR	Eumundi - Noosa Road	Don Napier Road	80	40	40				Improve channelisation
	13163	SR	Glasshouse Mountains Road	o - 30.14km	510	463	47				Undertake transport project planning
	13312 <sup>(5)</sup>	SR	Glasshouse Mountains Road	Bowen Road intersection	2,660	2,231		429			Improve traffic signals
	12252	TRI	Kawana Northbound Bus Station	Nicklin Way	1,638	1,600	15	23			Construct or upgrade bus station/s

						Estimated	Appro	ved <sup>(3)</sup>	Indicat	ive <sup>(4)</sup>		
Local government	Investment ID (1)	Category (2)	Investment name/Location	Location description	Indicative total cost	expenditure to 30 June 2017	2017-18	2018-19	2019-20 to 2020- 21	Beyond	Work description	
					\$'000	\$'000	\$'000	\$'000	\$'000	\$'000		
Sunshine Coast Regional (continued)	12809 <sup>(9)</sup>	LRRS	Kawana Way (Sunshine Motorway - Nicklin Way)	3.10 - 6.70km	22,000	16,316	5,242	442			Improve intersection/s	
	431223	SN	Maleny - Montville Road	Various locations	250		250				Install/retrofit pedestrian crossing/s and facilities	
	13135(5)	LRRS	Maleny - Stanley River Road	Myrtle Street / Maple Street intersection	134	10	89	35			Install pedestrian refuge/s	
	12443(5)	LRRS	Maroochydore - Mooloolaba Road	Wirraway Street (1.58 - 1.63km)	220	39	159	22	22		Improve intersection/s	
	12436	LRRS	Maroochydore - Noosa Road	Warren Road - Williams Street	900	174	726				Construct auxiliary lane/s	
	11761(5)	LRRS	Maroochydore - Noosa Road	David Low Way	2,837	2,614	224				Improve intersection/s	
	13273	MBI	Maroochydore (Fishermans Road) Boating Facility	Lions Park	1,000	100	900				Construct/upgrade boating infrastructure	
	12959	SR	Maroochydore Road	Pike Street and Killick Street intersections	1,150	550	300	300			Undertake transport project planning	
	12604(5)	LRRS	Nambour - Mapleton Road	1.94 - 2.07km	781	30	470	281			Install pedestrian refuge/s	
	342066	CW	Nicklin Way Cycleway	Beerburrum Street and Mooloolah River South abutment	2,200			50	2,150		Construct cycleway/s	
	12540	CW	Nicklin Way Cycleway	Gannawarra Drive - Lake Kawana Boulevard	1,100				1,100		Construct cycleway/s	
	13026	LRRS	Obi Obi Road Partial Link Study	4.37 - 6.21km	468	449	19				Undertake transport project planning	
	425458	SN	State road network upgrades	Various locations	150	50	100				Undertake miscellaneous works	
	12089	MM	Sunshine Coast Strategic Model Development	Various locations	838	488	200	150			Modelling	
	467886	SR	Sunshine Motorway	Buderim - Mooloolaba Interchange	500			500			Undertake transport project planning	
	11827	SR	Sunshine Motorway (Mooloolaba - Peregian)	Buderim Avenue - Mooloolaba Road interchange (2.07 - 4.66km)	1,028	930	98				Undertake transport project planning	
	316301	SR	Sunshine Motorway (Mooloolaba - Peregian)	Various locations	1,500		250	1,250			Install guardrail	
	12220	SR	Sunshine Motorway (Mooloolaba - Peregian) Mooloolah River Interchange Planning	o - o.23km	3,783	3,780	4				Undertake transport project planning	
	12562 <sup>(5)</sup>	SR	Sunshine Motorway (Tanawha - Mooloolaba)	0.05 - 6.89km	2,740	2,414	276	50	50		Install, improve or replace ITS hardware and field devices	
	468348	SR	Sunshine Motorway Widening	Dixon Road - Kawana Way	600			600			Undertake transport project planning	
	13596	SN	Transport Corridors Review Project	Various locations	673	645	28				Route planning	
Subtotal: Sunshine	e Coast Regional						13,412	6,900	4,155			

						Estimated	Appro	ved <sup>(3)</sup>	Indica	tive <sup>(4)</sup>	
Local government	Investment ID (a)	Category <sup>(2)</sup>	Investment name/Location	Location description	Indicative total cost	expenditure to 30 June 2017	2017-18	2018-19	2019-20 to 2020- 21	Beyond	Work description
					\$'000	\$'000	\$'000	\$'000	\$'000	\$'000	
Various local governments	13122	LRRS	Beerburrum Road	Sections : 2.02 - 15.21km	3,000	300	2,400	300			Improve intersection/s
	12749	MM	Connect Route Strategy Review	Various locations	547	377	70	100			Undertake transport project planning
	11915	CW	David Low Way Cycle Facility	Petrie Creek - Maroochy River	2,493	2,400	93				Construct cycleway/s
	12606	SN	Emergency Vehicle Priority Program	Various locations	711	331	190	190			Install, improve or replace ITS hardware and field devices
	14023	SN	Kawana Way upgrade planning	Woodlands Boulevard - Mooloolah River	966	507	358	100			Undertake transport project planning
	12728	SN	Major Development Projects Program	Various locations	489	289	200				Link planning
	13798	CW	North Coast Cycle Planning	Various locations	570	370	50	150			Undertake transport project planning
	13595	SN	Safety and Critical Maintenance Upgrades	Various locations	800	624	26	150			Undertake transport project planning
	13120	SN	South East Queensland Minor Urban Intersections upgrade	Various locations	630	490	100	40			Undertake transport project planning
	457451	MM	Southern Sunshine Coast - Public Transport Strategy Planning	Various locations	1,100		500	600			Network planning
	13006	SN	Speed camera enforcement bay implementation	Various locations	2,250	573	1,500	177			Install/replace rest areas, stopping places and pull over areas
	13099	MM	Sunshine Coast Household Travel Survey Program	Various locations	700	100	600				Modelling
Subtotal: Various	local governments						6,087	1,807			
Other works			Construction Works				2,628	3,350	7,281		
			Corridor and Minor Safety Enhancements				3,441	3,184	6,231		
			Corridor, Roadway and Structures Managemen	t			326	464	997		
			Enhanced Capacity funding commitment					2,432			
			Programmed Maintenance				16,528	22,133	50,748		
			Rehabilitation				24,882	36,176	75,796		
			Routine Maintenance				16,866	16,847	37,392		
			Traffic Management Enhancements				500				
			Traffic Operations				10,220	10,209	21,336		
			Transport Planning				2,738	1,465			
Subtotal: Other w	vorks						78,129	96,260	199,781		
Total: North Coast	t State Network					130,538	129,394	226,850			

### **Endnotes**

- (1) For other Queensland Government funded projects, see the Statewide commitments section or the relevant district's National Network, State Network and Local Network tables.
- (2) BW Busways; CW Cycleways; HR Heavy Rail; LR Light Rail; LRRS Local Roads of Regional Significance; MBI Maritime Boating Infrastructure; MNA Maritime Navigational Aids; MM Multi-modal; NN National Network; OBI Other Bus Infrastructure; ORI Other Rail Infrastructure; SN State Network; SR State Regional; SS State Strategic; TRI Transport-related Infrastructure.
- (3) In some instances, projects may include limited funding for planning activities. This does not guarantee continued funding for construction.
- (4) Allocations for projects scheduled to commence from 2019-20 and beyond are indicative, for planning purposes. Priorities may be re-evaluated annually on a needs basis, according to available funds. The majority of funding in 2018-19 and beyond will be held at a district level until works have been prioritised.
- (5) Funded through the Queensland Government's Safer Roads Sooner Program.
- (6) Funded through the Australian Government's Black Spot Programme.
- (7) This project includes Australian Government funding of \$11.67 million.
- (8) Funded by the Australian Government.
- (9) Funded by the Queensland Government's State Infrastructure Fund Priority Economic Works and Productivity Program.



Page intentionally blank

# **Local Network**

							Contributions		Estimated	Appro	oved <sup>(3)</sup>	Indic	ative	
Local government	Investment ID (4)	Category (2)	Investment name/Location	Location description	Indicative total cost	Local Government	Queensland Government	Australian Government	expenditure to 30 June 2017	2017-18	2018-19	2019-20 to 2020-21	Beyond	Work description
					\$'000	\$'000	\$'000	\$'000	\$'000	\$'000	\$'000	\$'000	\$'000	
Moreton Bay Regional	10634	LGCW	Buchanan Road	Visentin Road - Devine Court	700	350	350		175	175				Construct cycleway/s
	10635(4)	LGRD	Bunya Road	Drapers Crossing	6,860	3,430		3,430	150	3,280				Replace bridge/s
	426734 <sup>(5)</sup>	LGRD	Bunya Road	Farm Road	325			325		325				Replace/upgrade guardrail section/s and end/s
	432419	LGRD	Bunya Road	Jinker Track - Collins Road	1,465	793	672			672				Improve intersection/s
	10642	LGCW	Caboolture - Wamuran Rail Trail	Beerburrum Road - Station Road	260	130	130		65	65				Planning, design and program administration
	409192	LGCW	Caboolture - Wamuran Rail Trail (Stage 1)	Beerburrum Road - King Street	3,000	1,500	1,500			1,125	375			Construct cycleway / footpath/s and supporting infrastructure
	10584	LGCW	Dohles Rocks Road	Wagner Road - Bruce Highway	900	450	450		225	225				Construct cycleway/s
	425999 <sup>(5)</sup>	LGRD	Dohles Rocks Road	McClintock Drive intersection	20			20		20				Improve traffic signals
	407624	LGCW	Kedron Creek Bridge	Wahminda Park - Lanita Road	240	120	120			90	30			Construct cycleway / footpath/s and supporting infrastructure
	426466 <sup>(5)</sup>	LGRD	Kensington Way	Sovereign Avenue intersection	197			197		197				Improve traffic signals
	426407 <sup>(5)</sup>	LGRD	Klingner Road	Redcliffe Parade intersection	157			157		157				Construct roundabout/s
	426985 <sup>(5)</sup>	LGRD	New Settlement Road	Young Road intersection	465			465		465				Minor realignment of traffic lane/s
	432852	LGRD	Oakey Flat Road	Walkers Road	4,500	2,536	1,964			646	1,318			Improve intersection/s
Subtotal: Moretor	Bay Regional									7,442	1,723			
Noosa Shire	432914	LGSC	Bicentennial Drive	Sunshine Beach State School	120	66	54			54				Improve cycleway facilities
	12928	LGCW	Blakesley Street	Dylan Street - Sidoni Street	280	140	140		70	70				Construct cycleway/s
	12642	LGCW	Cooroy - Noosa Road	Golf Course Drive	550	350	200		100	100				Construct cycleway/s
	426236	LGRD	David Low Way	Woodland Drive - Plover Drive	600	383	217			217				Improve intersection/s
	188480	LGRD	David Low Way	Tingira Crescent - Mahogany Crescent (South)	800	583	217			217				Improve intersection/s
	12857	LGCW	Gympie Terrace	Gibson Road - Cloudsley Street	900	750	150		75	75				Construct cycleway/s
	13285	LGCW	Gympie Terrace	Cloudsley Street - Albert Street	50	25	25		13	13				Planning, design and program administration
	13052	LGCW	Hilton Terrace	Earl Street - Hilton Esplanade	1,950	1,550	400		200	200				Construct cycleway/s
	188643	LGRD	Hilton Terrace	Ernest Street	1,400	1,149	251			251				Improve intersection/s
	205674	LGCW	Sunrise Road	Sugar Glider Lane - Wust Road	50	25	25		13	13				Planning, design and program administration

							Contributions		Estimated	Appro	ved <sup>(3)</sup>	Indic	ative	
Local government	Investment ID (a)	Category (2)	Investment name/Location	Location description	Indicative total cost	Local Government	Queensland Government	Australian Government	expenditure to 30 June 2017	2017-18	2018-19	2019-20 to 2020-21	Beyond	Work description
					\$'000	\$'000	\$'000	\$'000	\$'000	\$'000	\$'000	\$'000	\$'000	
Noosa Shire (continued)	13201	LGCW	Weyba Road	Reef Street - Leslie Drive	100	50	50		25	25				Planning, design and program administration
	413144	LGCW	Weyba Road Cycleway	Reef Street - Lake Webya Drive and Swan Street - South Pacific Resort	1,400	700	700			525	175			Construct cycleway/s
Subtotal: Noosa S	ihire									1,760	175			
Somerset Regional	427701	LGRD	Atkinson Dam Road	Various locations	500	250	250			25	225			Duplicate bridge/s and approaches
	11441	LGCW	Brisbane Valley Highway	Brouff Road - Clive Street	559	280	280		140	140				Construct cycleway/s
	412476	LGCW	Brisbane Valley Highway	Toogoolawah High School - Crestbrook Street	650	325	325			244	81			Construct cycleway/s
	12066	LGCW	Brisbane Valley Rail Trail	Toogoolawah - Moore	1,800		1,800			1,800				Construct cycleway/s
	427737	LGRD	Clarendon Road	Main Street and Lindemans Road	430	215	215			215				Improve intersection/s
	187660	LGRD	Claus Road	Glamorgan Vale Road	350	175	175		27	148				Improve intersection/s
	412377	LGCW	D'Aguliar Highway	Kilcoy Creek - Saleyard Road	650	325	325			244	81			Construct cycleway/s
	412336	LGCW	Esk - Hampton Road	Pipeliner Park - Redbank Creek	400	200	200			150	50			Construct cycleway/s
	427645	LGRD	Fernvale Drive	Chatham Street - Applewoods Lane	400	200	200			200				Rehabilitate pavement
	412319	LGCW	Forest Hill Fernvale Road	Peregrine Drive - Sea Eagle Drive	450	225	225			169	56			Construct cycleway/s
	11617	LGRD	Hine Road	Bridge No. 1 and No. 2	749	225	524		518	6				Replace bridge/s
	11508	LGRD	Macfarlane Road	Postmans Gully	888	266	621		550	71				Replace bridge/s and approaches
	12067	LGCW	Prospect Street	Peregrine Drive - Park Street	475	238	238		178	59				Construct cycleway/s
	412221	LGCW	Prospect Street	Park Street intersection	160	80	80			60	20			Construct cycleway / footpath/s and supporting infrastructure
	423969	LGCW	William Street	Kilcoy Creek - Carseldine Street	33		33			24	8			Planning, design and program administration
Subtotal: Somers	et Regional									3,555	521			
Sunshine Coast Regional	430858	LGRD	Doonan Bridge Road	Arcoona Road	1,935	1,148	787			329	458			Construct to new sealed two lane standard
	426270 <sup>(5)</sup>	LGRD	Kiel Mountain Road	Bruce Highway overpass - Diddillibah Road / Eudlo Flats Road intersection	95			95		95				Widen and seal shoulder/s
	431090	LGSC	Menzies Drive	Pacific Paradise State School	400	200	200			200				Construct cycleway / footpath/s and supporting infrastructure
	409239	LGCW	Mooloolaba - Minyama Cycleway	Bindaree Crescent - River Esplanade (Mayes Canal)	5,157	2,579	2,579			1,934	645			Construct cycleway/s

							Contributions		Estimated	Appro	ved <sup>(3)</sup>	Indicative		
Local government	Investment ID (1)	Category (2)	Investment name/Location	Location description	Indicative total cost	Local Government	Queensland Government	Australian Government	expenditure to 30 June 2017	2017-18	2018-19	2019-20 to 2020-21	Beyond	Work description
					\$'000	\$'000	\$'000	\$'000	\$'000	\$'000	\$'000	\$'000	\$'000	
Sunshine Coast Regional (continued)	12463	LGCW	Mooloolaba - Minyama Cycleway (Stage 5)	Bindaree Crescent - River Esplanade (Mayes Canal)	75	38	38		28	9				Planning, design and program administration
	426686 <sup>(5)</sup>	LGRD	Sugar Road	Wises Road intersection	56			56		56				Install/replace signs
	426073 <sup>(5)</sup>	LGRD	University Way	Chancellor Village Boulevard intersection	17			17		17				Improve traffic signals
	425678 <sup>(5)</sup>	LGRD	Wises Road	Kayleigh Drive West / Darby Close intersection	10			10		10				Improve traffic signals
Subtotal: Sunshin	e Coast Regional									2,650	1,103			
Various local governments	12492	LGRD	Emergency Vehicle Priority system installation	Various locations	171		171		86	85				Undertake miscellaneous works
Subtotal: Various l	local governments									85				
Other works			Local Government Transport Dev	elopment						2,006	1,178	5,643		
Subtotal: Other wo	al: Other works										1,178	5,643		
Total: North Coast	orth Coast Local Network									17,498	4,700	5,643		

### **Endnotes**

- (1) For other Queensland Government funded projects, see the Statewide commitments section or the relevant district's National Network, State Network and Local Network tables.
- (2) LGAC Local Government Roads Alliance Capability; LGAR Local Government Air; LGBI Local Government Bus Infrastructure; LGCW Local Government Cycleway; LGFI Local Government Ferry Infrastructure; LGMA Local Government Maritime; LGRD Local Government Road; LGSC Local Government School Infrastructure; TRIG Transport-related Infrastructure Grants.
- (3) Allocations have been rounded to the nearest thousand dollars.
- (4) Part of the Australian Government's Bridges Renewal Programme, jointly funded by the Australian Government and Local Government Authorities.
- (5) Funded through the Australian Government's Black Spot Programme.