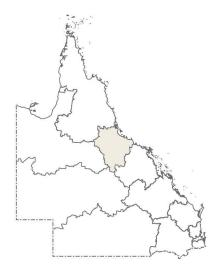


Townsville Office

Floor 5, Townsville Government Office Building, 445 Flinders Street | Townsville | Qld 4810 PO Box 1089 | Townsville | Qld 4810

(07) 4421 8703 engagement.northern@tmr.qld.gov.au



Legend

National road network

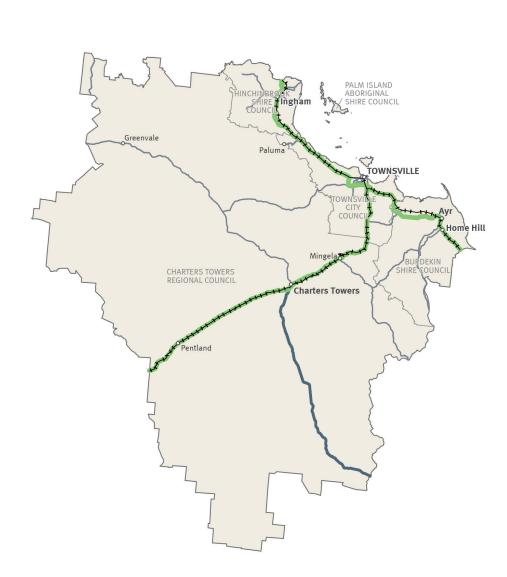
State strategic road network

State regional and other district road

National rail network

Other railway

Local government boundary



Northern

Overview

The Northern District covers an area of about 80,249km², or around 4.6% of Queensland¹. This area extends from the Cardwell Range in the north of the district to 50km south of Lake Buchanan, and from Townsville in the east to the west of Charters Towers.

The district has an estimated residential population of about 238,233 or around 5.0% of Queensland's total population¹.

The district looks after about 1,143km of other statecontrolled roads and about 515km of the National Land Transport Network.

District program highlights

In 2016-17 we completed:

- Construction of the Townsville Ring Road (Section 4) to provide a high-speed bypass of Townsville for heavy and commercial vehicles, jointly funded by the Australian Government and Queensland Government.
- Construction of a bridge and approaches at Yellow Gin Creek on the Bruce Highway at Inkerman, jointly funded by the Australian Government and Queensland Government.

- Construction of overtaking lanes on the Bruce Highway, between Alligator Creek Road and Allendale Drive, south of Townsville, funded by the Australian Government.
- Construction of a bridge and approaches at Arnot Creek on the Bruce Highway, north of Ingham, jointly funded by the Australian Government and Queensland Government.
- Reconfiguration work on two intersections of the Bruce Highway, between Bowden Road and Church Road, as well as widening, sealing and wide-centre line treatment between Veales Road and Pope Road, jointly funded by the Australian Government and Queensland Government.
- Construction of northbound and southbound overtaking lanes on the Bruce Highway, between Bannisters Bog and Didgeridoo Lagoon, and West Barratta to Jerona Road, funded by the Australian Government.
- Construction of a southbound overtaking lane on the Bruce Highway, between Rollingstone weighpad and Hencamp Creek, funded by the Australian Government.
- Construction of a heavy vehicle decoupling pad on the Townsville Port Road, providing transport operators with dedicated public facilities to safely break down road trains.
- Upgrades to the Ocean Creek boat ramp including realigning the boat ramp, widening to three lanes and raising the top of the ramp to allow for improved access during high tides.

In 2017-18 we will:

- Continue pavement widening on various sections of the Gregory Developmental Road, for freight and productivity gains and to enhance this strategic Drive Tourism route.
- Continue the replacement of the bridge and approaches at Cape River to improve flood immunity on the Gregory Developmental Road, 116km south of Charters Towers.
- Continue duplication, from two to four lanes, of Riverway Drive between Gollogly Lane and Allambie Lane, at Thuringowa.
- Continue construction of the Cattle Creek and Frances Creek bridges on the Bruce Highway, between Townsville and Ingham, jointly funded by the Australian Government and Queensland Government.
- Complete construction of northbound and southbound overtaking lanes on the Bruce Highway, between Scovazzis Road and Como Road, as well as widening of the highway, between Masters Road and Larsens Road, jointly funded by the Australian Government and Queensland Government.
- Continue rehabilitation of the Burdekin River Bridge on the Bruce Highway, jointly funded by the Australian Government and Oueensland Government.
- Commence pavement widening on the Bruce Highway, between Deep Creek and Bluewater Creek, jointly funded by the Australian Government and Queensland Government.

¹ Queensland Government Statistician's Office (Queensland Treasury) Queensland Regional Profiles. www.qgso.qld.gov.au (retrieved 9 March 2017).

- Commence procurement for a design and construct contractor to upgrade the Haughton River Floodplain on the Bruce Highway, north of Ayr, jointly funded by the Australian Government and Queensland Government.
- Continue working with Townsville City Council to deliver the Townsville City Bus Station.
- Complete construction of a new floating walkway at Dungeness, near Lucinda.
- Commence pavement strengthening and rehabilitation on various sections of the Flinders Highway, between Townsville and Charters Towers, jointly funded by the Australian Government and Queensland Government.
- **Future plans**

We are continuing to plan for the future transport requirements of residents in the Northern District.

In 2017-18 we plan to:

- Continue planning of the Townsville Northern Access Capacity Upgrade on the Bruce Highway, north of the Ring Road to Black River Road.
- Continue planning to assess the structural integrity of Rooney's Bridge, on South Townsville Road (Abbott Street).
- Continue concept planning work for the Burdekin Deviation.
- Continue planning for three new Flinders Highway overtaking lanes.

- Continue planning for the duplication of the Townsville Connection Road (Stuart Drive), between University Road and Viles Street.
- Continue planning for the duplication of South Townsville Road (Abbott Street), between Lakeside Drive and Brooks Street.
- Continue planning for capacity and flood immunity upgrades to Woolcock Street, between Ingham Road and North Shore Boulevard.
- Continue planning for Bohle River Bridge Cycle and Pedestrian Facilities on Woolcock Street, beside the existing Bohle River Bridges.


National Network

			Investment name/Location			Contril	outions	Estimated	Approved	Indicative			
Local government	Investment ID (a)	Commonwealth number		Location description	Indicative total cost	Australian Government	Queensland Government / Other	expenditure to 30 June 2017	2017-18	2018-19	2019-20 to 2020-21	Beyond	Work description
					\$'000	\$'000	\$'000	\$'000	\$'000	\$'000	\$'000	\$'000	
Burdekin Shire	9044	048994-13QLD-NP	Bruce Highway (Ayr - Townsville)	3.20 - 4.60km	2,800	2,240	560	68	570	1,882	280		Widen pavement
	9410		Bruce Highway (Ayr - Townsville)	Bojack Road - Fiveways Road (Burdekin Deviation)	1,600		1,600	2	298	1,300			Undertake transport project planning
	8472	048994-13QLD-NP	Bruce Highway (Ayr - Townsville)	Sections : 43.20 - 60.00km	2,000	1,600	400	950	1,050				Widen and seal
	8785		Bruce Highway (Ayr - Townsville)	Haughton River Floodplain (Horseshoe Lagoon - Palm Creek)	515,000	412,000	103,000	7,000	10,000	100,000	398,000		Construct bridge/s and approaches
	399292		Bruce Highway (Ayr - Townsville)	Burdekin Deviation	48,000	38,400	9,600		175	1,500	33,038	13,288	Undertake transport project planning
	13291 ⁽²⁾	030156-08QLD-NP	Bruce Highway (Bowen - Ayr)	Burdekin River	43,750	25,000	18,750	38,733	2,900	2,117			Rehabilitate bridge/s and culvert/s
Subtotal: Burdekin	n Shire								14,993	106,799	431,318		
Charters Towers Regional	9496 ⁽³⁾		Flinders Highway (Townsville - Charters Towers)	School Street intersection	1,297		1,297	170	920	7	200		Improve channelisation
	213215 ⁽⁴⁾	067212-16QLD- NAR	Flinders Highway (Townsville - Charters Towers)	78.50 - 81.50km and 104.96 - 109.76km	17,000	13,600	3,400	1,045	4,969	5,930	5,056		Rehabilitate pavement
Subtotal: Charters	Towers Regional								5,889	5,937	5,256		
Hinchinbrook Shire	399270		Bruce Highway (Ingham - Innisfail)	Ingham - Cardwell Range	48,000	38,400	9,600			50	34,663	13,288	Undertake transport project planning
	9521	048994-13QLD-NP	Bruce Highway (Townsville - Ingham)	Hechts Road - Yuruga Road (95.10 - 99.80km)	9,170	7,336	1,834	50	1,000	8,120			Widen pavement
	9756	048994-13QLD-NP	Bruce Highway (Townsville - Ingham)	Yuruga Road - Easter Creek (101.30 - 102.50km)	1,800	1,440	360	100	400	1,300			Widen pavement
	10013	051583-13QLD-NP	Bruce Highway (Townsville - Ingham)	Cattle Creek and Frances Creek	118,900	95,120	23,780	21,821	42,800	11,164	43,115		Construct bridge/s and approaches
	103394 ⁽⁵⁾	051574-13QLD-NP	Bruce Highway (Townsville - Ingham)	113.66 - 118.00km	1,950	1,560	390	1,904	46				Improve intersection/s
Subtotal: Hinchink	brook Shire								44,246	20,634	77,778		
Townsville City	11766 ⁽⁵⁾	048994-13QLD-NP	Bruce Highway (Ayr - Townsville)	Billabong Sanctuary - Sunbird Motel (69.50 - 71.25km)	5,160	4,128	1,032	658	1,443	3,059			Widen pavement
	12266	048994-13QLD-NP	Bruce Highway (Ayr - Townsville)	Three Sisters Road - Billabong Sanctuary (67.90 - 69.30km)	4,500	3,600	900	939	3,237	324			Widen pavement
	12146	048994-13QLD-NP	Bruce Highway (Southern Access Corridor)	Sunbird Motel - Railway Overpass (71.25 - 75.00km)	350	280	70	50	300				Widen pavement
	11736	048994-13QLD-NP	Bruce Highway (Townsville - Ingham)	Deep Creek - Bluewater Creek (40.40 - 42.90km)	7,500	6,000	1,500	400	7,100				Widen pavement
	11992		Bruce Highway (Townsville - Ingham)	Woolcock Street - Ingham Road (23.46 - 24.00km)	1,150		1,150	15	235	900			Undertake transport project planning

						Contri	butions	Estimated	Approved		Indicative		Work description
Local government	Investment ID (a)	Commonwealth number	Investment name/Location	Location description	Indicative total cost	Australian Government	Queensland Government / Other	expenditure to 30 June 2017	2017-18	2018-19	2019-20 to 2020-21	Beyond	
					\$'000	\$'000	\$'000	\$'000	\$'000	\$'000	\$'000	\$'000	
Townsville City (continued)	12240	048994-13QLD-NP	Bruce Highway (Townsville - Ingham)	Two Mile Creek - Sleeper Log Creek (45.40 - 46.40km)	1,500	1,200	300	185	1,315				Widen pavement
	118189	051574-13QLD-NP	Bruce Highway (Townsville - Ingham)	Various locations	4,812	3,850	962	1,240	2,714	858			Reapply surface delineation
	319179		Bruce Highway (Townsville - Ingham)	Townsville Northern Access (30.70 - 34.90km)	63,250	50,600	12,650			600	62,650		Improve intersection/s
	11990		Bruce Highway (Townsville - Ingham) - capacity upgrade planning	Townsville Northern Access (30.70 - 34.90km)	1,700		1,700	160	652	888			Undertake transport project planning
	11848		Bruce Highway (Townsville - Ingham), cycle and pedestrian facilities planning	Bohle River Bridge	250		250	50	200				Undertake transport project planning
	11525 ⁽⁵⁾		Flinders Highway (Townsville - Charters Towers)	12.00 - 35.00km	7,800		7,800	3,551	4,249				Install, upgrade or replace roadside delineation
	11898		Flinders Highway (Townsville - Charters Towers)	North east of Woodstock	450		450	290	160				Undertake transport project planning
Subtotal: Townsvil	lle City								21,605	6,629	62,650		
Other works			Construction Works			57,524	14,939		1,289	8,385	62,790		
			Corridor and Minor Safety Enhancements	5		221	12		86	49	98		
			Corridor, Roadway and Structures Manag	ement			26		26				
			Programmed Maintenance			4,537			1,240	1,099	2,198		
			Rehabilitation			4,817			1,083	1,248	2,486		
			Routine Maintenance			7,596	1,479		3,412	1,883	3,780		
			Traffic Operations			2,800			700	700	1,400		
			Transport Planning				10		10				
Subtotal: Other works								7,846	13,364	72,752			
Total: Northern National Network								94,579	153,363	649,753			
Australian Government contributions								71,799	121,184	521,196			
Queensland Gover	nment and Other co	ntributions							22,780	32,179	128,557		
Total : Contribution	ns								94,579	153,363	649,753		

Endnotes

- (1) For other Australian Government funded projects, see Statewide commitments section or the relevant district's National Network, State Network and Local Network tables.
- (2) Includes an agreed contribution from Queensland Rail of \$18.7 million.
- (3) Funded through the Queensland Government's Safer Roads Sooner Program.
- (4) Part of the Australian Government's Northern Australia Roads Programme, jointly funded by the Australian Government and Queensland Government.
- (5) Project delivery accelerated under the Queensland Government's Accelerated Works Program.



Page intentionally blank


State Network

						Estimated	Appro	ved ⁽³⁾	Indicat	tive ⁽⁴⁾		
Local government	Investment ID (a)	Category (2)	Investment name/Location	Location description	Indicative total cost	expenditure to 30 June 2017	2017-18	2018-19	2019-20 to 2020- 21	Beyond	Work description	
					\$'000	\$'000	\$'000	\$'000	\$'000	\$'000		
Charters Towers Regional	292640	LRRS	Burdekin Falls Dam Road	Devils Elbow Creek Bridge	525	400	125				Rehabilitate bridge/s and culvert/s	
	10056	SS	Gregory Developmental Road (Belyando Crossing - Charters Towers)	Various locations	818	658	160				Undertake transport project planning	
	10185(5)	SS	Gregory Developmental Road (Belyando Crossing - Charters Towers)	Cape River Bridge (84.70 - 86.90km)	34,600	2,325	16,275	8,000	8,000		Replace bridge/s and approaches	
	315972 ⁽⁶⁾	SS	Gregory Developmental Road (Belyando Crossing - Charters Towers)	Sardine Creek - Boomerang Creek	5,790	150	300	5,340			Widen and seal	
	10058(5)	SR	Gregory Developmental Road (Charters Towers - The Lynd)	Various locations	42,280	4,406	10,000	15,000	12,874		Rehabilitate and widen	
Subtotal: Charters	Towers Regional						26,860	28,340	20,874			
Townsville City	12306	SR	Abbott Street capacity upgrade	Townsville	1,050	385	365	300			Undertake transport project planning	
	11560	CW	Bohle River Bridge Cycleway	Ingham Road - Shaw Road	6,386			469	5,917		Construct cycleway/s	
	12397	CW	Douglas - Garbutt Road Cycleway	Yolanda Drive - Charles Barton Bridge	835		682	10	143		Construct cycleway/s	
	486400	SS	Flinders Highway (Townsville - Charters Towers)	Various Locations	1,000	365	635				Construct overtaking lane/s	
	11528(7)	LRRS	Garbutt - Upper Ross Road (Riverway Drive)	Gollogly Lane - Allambie Lane	35,000	5,743	14,291	14,967			Duplicate from two to four lanes	
	480057	SR	Garbutt - Upper Ross Road (Riverway Drive) capacity upgrade	Allambie Lane - Dunlop Street	600		50	550			Undertake transport project planning	
	12367 ⁽⁸⁾	SR	Hervey's Range Developmental Road (Townsville - Battery)	4.00 - 17.00km	7,810	6,863	400		547		Install, upgrade or replace roadside delineation	
	301618	LRRS	North Ward Road	Stagpole Street intersection	611	10	190	411			Improve traffic signals	
	309067	LRRS	North Ward Road	Martinez Avenue intersection	29	10	19				Improve traffic signals	
	12234	CW	North Ward Road Cycleway	Leichhardt Street - Ingham Road	670	200	470				Construct cycleway/s	
	301767	SR	Ross River Road	Anne Street intersection	597	30	567				Upgrade pedestrian facilities	
	11875	CW	Saunders Street Cycleway	Rooney Street intersection	440	290	150				Construct cycleway/s	
	12019 ⁽⁹⁾	SR	South Townsville Road	Abbott Street / Oonoonba Road intersection	2,353	268	2,085				Improve traffic signals	
	12262	SR	South Townsville Road	Sections : 0 - 5.47km	275	228	22	25			Undertake miscellaneous works	
	12260	SR	South Townsville Road, bridge assessment	Rooney's Bridge	322	237	85				Undertake transport project planning	

						Estimated	Appro	ved ⁽³⁾	Indicat	ive ⁽⁴⁾	
Local government	Investment ID (s)	Category (2)	Investment name/Location	Location description	Indicative total cost	expenditure to 30 June 2017	2017-18	2018-19	2019-20 to 2020- 21	Beyond	Work description
					\$'000	\$'000	\$'000	\$'000	\$'000	\$'000	
Townsville City (continued)	353696	CW	Townsville CBD - Douglas Cycleway	Townsville Hospital - Yolanda Drive	1,024				1,024		Construct cycleway/s
	11597	SR	Townsville Connection Road	Bowen Road / Rising Sun intersection (7.56 - 7.60km)	655	230	425				Undertake transport project planning
	11719	LRRS	Townsville Connection Road	Ross River Bridge		249	700	151			Undertake transport project planning
	11815	ORI	Townsville Eastern Access Rail Corridor planning	Cluden - Port of Townsville		1,500	4,500				Undertake transport project planning
	12341	SR	Townsville Port Road	7.04 - 7.60km	450	50	400				Undertake transport project planning
Subtotal: Townsvil	Subtotal: Townsville City					26,036	16,883	7,631			
Various local governments	13955	SN	Safety and Critical Maintenance Upgrades	Various locations	687	478	59	150			Undertake transport project planning
Subtotal: Various l	ocal governments						59	150			
Other works			Construction Works				590	37,999	107,000		
			Corridor and Minor Safety Enhancements				1,323	394	1,057		
			Corridor, Roadway and Structures Managemen	t			454	435	884		
			Programmed Maintenance				8,173	8,860	20,184		
			Rehabilitation				8,026	9,555	22,373		
			Routine Maintenance				6,895	8,478	18,189		
			Traffic Management Enhancements				1,000				
			Traffic Operations				5,100	5,095	10,595		
	Transport Planning					1,430	1,005				
Subtotal: Other wo	orks						32,991	71,821	180,282		
Total: Northern Sta	ate Network						85,946	117,194	208,787		

Endnotes

- (1) For other Queensland Government funded projects, see the Statewide commitments section or the relevant district's National Network, State Network and Local Network tables.
- (2) BW Busways; CW Cycleways; HR Heavy Rail; LR Light Rail; LRRS Local Roads of Regional Significance; MBI Maritime Boating Infrastructure; MNA Maritime Navigational Aids; MM Multi-modal; NN National Network; OBI Other Bus Infrastructure; ORI Other Rail Infrastructure; SN State Network; SR State Regional; SS State Strategic; TRI Transport-related Infrastructure.
- (3) In some instances, projects may include limited funding for planning activities. This does not guarantee continued funding for construction.
- (4) Allocations for projects scheduled to commence from 2019-20 and beyond are indicative, for planning purposes. Priorities may be re-evaluated annually on a needs basis, according to available funds. The majority of funding in 2018-19 and beyond will be held at a district level until works have been prioritised.
- (5) Funded by the Queensland Government's State Infrastructure Fund Significant Regional Infrastructure Projects Program.
- (6) Part of the Australian Government's Northern Australia Beef Roads Programme, jointly funded by the Australian Government and Queensland Government
- (7) Funded by the Queensland Government's State Infrastructure Fund Priority Economic Works and Productivity Program.
- (8) Project delivery accelerated under the Queensland Government's Accelerated Works Program.
- (9) Funded through the Queensland Government's Safer Roads Sooner Program.



Page intentionally blank

Local Network

							Contributions		Estimated	Appro	ved ⁽³⁾	Indic	ative		
Local government	Investment ID (s)	Category (2)	Investment name/Location	Location description	Indicative total cost	Local Government	Queensland Government	Australian Government	expenditure to 30 June 2017	2017-18	2018-19	2019-20 to 2020-21	Beyond	Work description	
					\$'000	\$'000	\$'000	\$'000	\$'000	\$'000	\$'000	\$'000	\$'000		
Burdekin Shire	286484	LGRD	Adelaide Street	Burdekin Christian College	240	120	120			120				Construct footpath/s	
	9358	LGCW	Beach Road	Patricia Road - Basilio Court	445	248	197		99	99				Construct cycleway/s	
	9165	LGRD	Brown Road	0.50 - 4.50km	1,683	842	842		464	79	299			Install minor culvert/s	
	379497	LGRD	Day Road	0.90 - 4.10km	400	200	200				100	100		Construct to sealed standard	
	373623	LGRD	Fourth Street	o.48 - o.83km	200	100	100			100				Rehabilitate pavement	
	379627	LGRD	Giddy Road	Plantation Creek Bridge	798	399	399					399		Construct bridge/s	
	412219	LGCW	International Park	Beach Road - Clayton Street	358	215	143			107	36			Construct cycleway/s	
	371841	LGRD	Ivory Road	Fiveways Road	400	200	200			100	100			Improve intersection/s	
	373324	LGRD	Seventh Avenue	Sixteenth Street - Bruce Highway	200	100	100			100				Construct footpath/s	
Subtotal: Burdekin	Shire									705	535	499			
Charters Towers Regional	9998	LGRD	Bluff Road	8.32 - 8.38km	200	100	100				100			Install minor culvert/s	
	367300	LGRD	Ewan Road	Hidden Valley - Paluma	793	396	396				396			Rehabilitate pavement	
	10096	LGRD	Gill Street	Church Street - Boundary Street	4,073	2,161	1,911		495	831	335	250		Rehabilitate and overlay (>75mm)	
	424815 ⁽⁴⁾	LGRD	Gill Street	Vulture Street intersection	300	150		150		150				Construct roundabout/s	
	371847	LGRD	Weir Road	MacPherson Street	300	150	150					150		Improve intersection/s	
	376772	LGRD	Weir Road	Sheep Station Creek	863	431	431					431		Install major culvert/s	
Subtotal: Charters	Towers Regional									981	831	831			
Hinchinbrook Shire	374592	LGRD	Abergowrie Road	39.60 - 54.80km	100	50	50			50				Improve drainage	
	374715	LGRD	Elhpinstone Pocket Road	o - 26.00km	548	274	274			74	75	125		Pave and seal	
	374537	LGRD	Furber Road	o - 8.10km	100	50	50			50				Improve drainage	
	10991	LGRD	Hawkins Creek Road	12.00 - 13.00km	220	110	110		35	25	25	25		Rehabilitate bridge/s and culvert/s	
	374945	LGRD	Lannercost Extension Road	o - 8.95km	346	173	173				74	99		Pave and seal	
	11214	LGCW	McIlwraith Street	Cane Growers Lane - Dutton Street	600	300	300		225	75				Construct cycleway/s	
	373432	LGRD	Menzies Street	0 - 0.51km	100	50	50			50				Pave and seal	
	11249	LGRD	Mount Fox Road	Various locations	1,203	601	601		301	100	100	100		Rehabilitate pavement	
	11000	LGRD	Mount Gardiner Road	9.00 - 12.60km	947	474	474		174	100	100	100		Reseal - bitumen chip	
	374789	LGRD	Taylors Beach Road	0 - 6.61km	150	75	75				75			Pave and seal	
	10959	LGRD	Wallaman Falls Road	25.25 - 27.57km	1,296	648	648		498	50	50	50		Widen and seal	
Subtotal: Hinchinb	rook Shire									574	499	499			

							Contributions		Estimated	Appro	ved ⁽³⁾	Indic	ative	
Local government	Investment ID (a)	Category (2)	Investment name/Location	Location description	Indicative total cost	Local Government	Queensland Government	Australian Government	expenditure to 30 June 2017	2017-18	2018-19	2019-20 to 2020-21	Beyond	
					\$'000	\$'000	\$'000	\$'000	\$'000	\$'000	\$'000	\$'000	\$'000	
Palm Island Aboriginal Shire	427736	LGAR	Beach Road	Palm Island Aerodrome	50		50			50				Undertake safety improvements
	427386	LGRD	Main Road	North of Sandy Boyd bridge	250		250			250				Overlay asphalt (>75mm)
Subtotal: Palm Isla	and Aboriginal Shire	•								300				
Townsville City	12310	LGCW	Bayswater Road	Duckworth Street roundabout	57	29	29					29		Improve cycleway facilities
	12211	LGSC	Charles Street	Heatley State School	180	90	90				90			Install pedestrian refuge/s
	12030	LGSC	Eighth Street	Railway Estate State School	85	43	43			43				Construct footpath/s
	354137	LGSC	Evans Street	Belgian Gardens State School	100	50	50				50			Construct footpath/s
	11439	LGSC	Garland Road	Bohlevale State School	60	30	30			30				Install pedestrian refuge/s
	11534	LGRD	Ingham Road	Webb Drive	3,475	2,745	730			730				Improve intersection/s
	11859	LGRD	Ingham Road	Everett Street	4,149	2,075	2,075		1,442	632				Improve intersection/s
	424864 ⁽⁴⁾	LGRD	Ingham Road	Meenan Street	635			635		635				Improve intersection/s
	354143	LGRD	Ingham Road	Enterprise Street	4,777	3,420	1,357				1,357			Improve intersection/s
	173317(5)	LGRD	Ingham Road	Various locations	11,800	5,900		5,900	400	2,250	2,250	1,000		Improve intersection/s
	11752	LGSC	McLean Street	Currajong State School	138	76	62			62				Construct footpath/s
	11843	LGCW	Nathan Street	Charles Barton Bridge - Cranbrook Park	120	60	60		30	30				Construct cycleway/s
	12351	LGRD	North Shore Boulevard	Erskine Place - Waterway Drive	15,500	14,064	1,436					1,436		Duplicate from two to four lanes
	315963	TRIG	Townsville City Bus Station	Ogden Street	4,007		4,007		1,001	2,007	1,000			Upgrade bus stops
Subtotal: Townsvil	ubtotal: Townsville City							6,419	4,747	2,465				
Other works Local Government Transport Development									128	35	5,940			
Subtotal: Other wo	orks									128	35	5,940		
Total: Northern Lo	cal Network									9,107	6,647	10,234		

Endnotes

- (1) For other Queensland Government funded projects, see the Statewide commitments section or the relevant district's National Network, State Network and Local Network tables.
- (2) LGAC Local Government Roads Alliance Capability; LGAR Local Government Air; LGBI Local Government Bus Infrastructure; LGCW Local Government Cycleway; LGFI Local Government Ferry Infrastructure; LGMA Local Government Maritime; LGRD Local Government Road; LGSC Local Government School Infrastructure; TRIG Transport-related Infrastructure Grants.
- (3) Allocations have been rounded to the nearest thousand dollars.
- (4) Funded through the Australian Government's Black Spot Programme.
- (5) Part of the Australian Government's Heavy Vehicle Safety and Productivity Programme, jointly funded by the Australian Government and Local Government Authorities.



Page intentionally blank