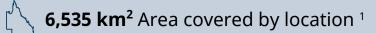
# South Coast


# **Key facts**



( **19.95%** Population of Queensland <sup>1</sup>

868 km Other state-controlled road network





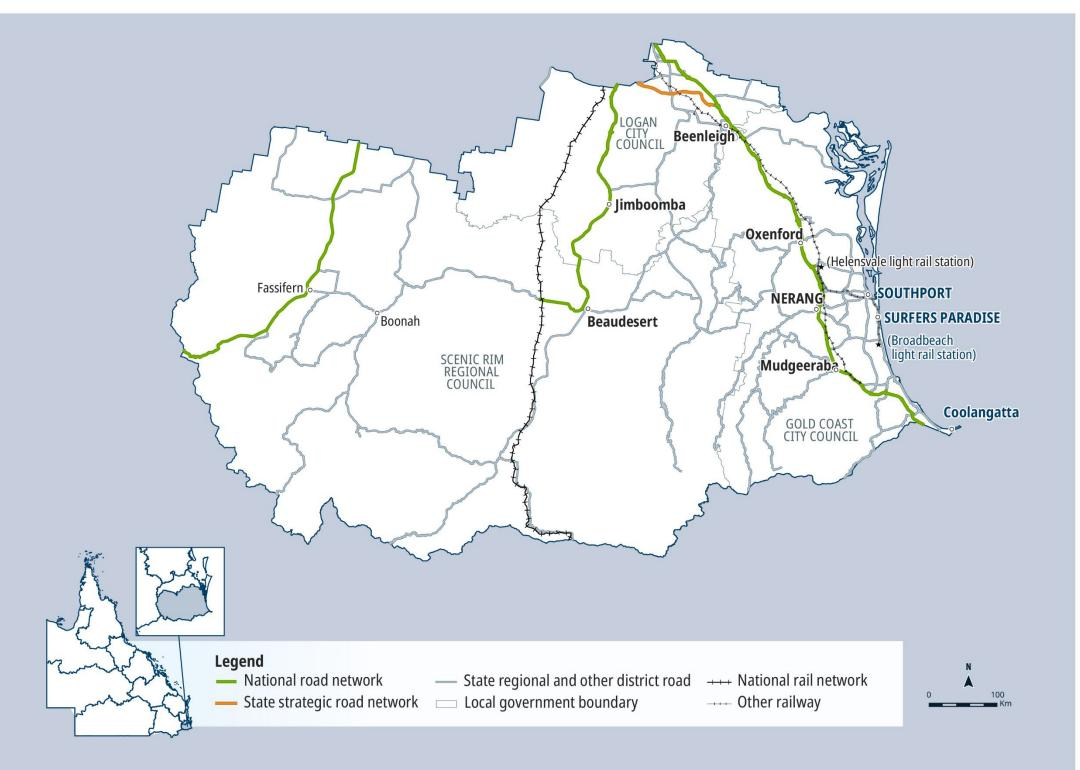


# **Contact details**

Office: Nerang Address: 36–38 Cotton Street | Nerang | Qld 4211 Postal: PO Box 442 | Nerang | Qld 4211 Phone: (07) 5563 6600 Email: southcoast@tmr.qld.gov.au

See **Reference section** (Notes for Map Pages) for further details.





# **Planned investments**

# Projects: \$1 billion plus

AG = Australian Government funding, QG = Queensland Government funding, Local/Other = Local Government or other funding partners.

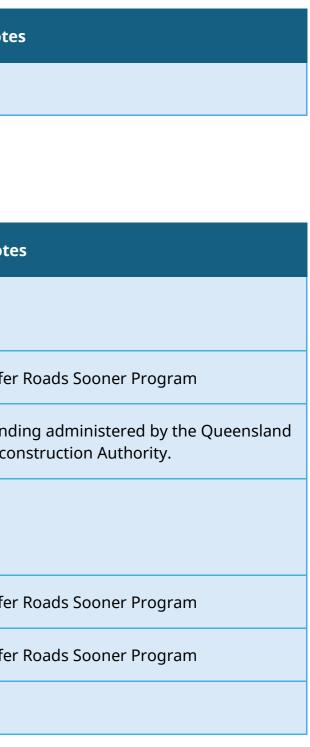
Investment ID	Project title	AG	QG	Local/ Other	Planning	Procurement	Construction Start	Not
2543934	Pacific Motorway, Daisy Hill to Logan Motorway, funding allocation	•	•		Underway	-	-	

### Projects: Up to \$250 million

AG = Australian Government funding, QG = Queensland Government funding, Local/Other = Local Government or other funding partners.

Investment ID	Project title	AG	QG	Local/ Other	Planning	Procurement	Construction Start	Note
2612588	Beaudesert - Beenleigh Road and Mundoolun Connection Road intersection, improve safety		•		V	Mid 2025	Late 2025	
2613290	Beaudesert - Beenleigh Road and Mundoolun Road, improve intersection		•		√	Mid 2025	Early 2026	Safe
3440401	Beaudesert - Beenleigh Road, 2024 Disaster Recovery Funding Arrangements reconstruction works	•	•		-	-	-	Func Reco
3515374	Beaudesert - Beenleigh Road, Bannockburn Road and Belivah Road intersection (Windaroo), install traffic signals		•		Underway	2026-27	2026-27	
1836448	Beaudesert - Boonah Road (Coulson), improve safety		•		√	Early 2026	Mid 2026	Safe
3516130	Beaudesert - Boonah Road (Wyaralong Dam), install guardrail		•		Underway	Mid 2026	2026-27	Safe
3617661	Beaudesert – Boonah Road, install passing lanes, planning		•		2026-27	-	-	

### QTRIP 2025-26 to 2028-29 South Coast



Investment ID	Project title	AG	QG	Local/ Other	Planning	Procurement	Construction Start	Note
3617706	Beaudesert – Boonah Road, Teviot Brook Bridge (Coulson) replacement, planning		•		2026-27	-	-	
2612606	Beaudesert - Nerang Road (Christie Street) and Lamington National Park Road (Kidston Street) (Canungra), pedestrian safety improvements		•		Underway	-	-	
3516004	Beaudesert - Nerang Road (Witheren), undertake safety improvements		•		Underway	Early 2026	Mid 2026	Safe
2352626	Beenleigh Connection Road and City Road (Beenleigh), upgrade intersection	•	•		Underway	2026-27	2027-28	The scop proje inve
3439786	Boonah - Rathdowney Road, 2024 Disaster Recovery Funding Arrangements reconstruction works	•	•		Underway	Early 2026	2026-27	Funo Reco
2682739	Brisbane - Beenleigh Road, Jacaranda Avenue to Chambers Flat Road, planning		•		Underway	-	-	
3048562	Brisbane - Beenleigh Road (Kingston Road), Moss Street and Rudge Street (Woodridge), improve intersection		•		Underway	-	-	
3516083	Brisbane - Beenleigh Road (Logan River Road) and Holmview Road (Holmview), improve intersection		•		Underway	2026-27	2026-27	Safe
2667114	Brisbane - Beenleigh Road, improve safety		•		Underway	Mid 2026	2026-27	High
3055682	Burleigh Connection Road and Varsity Lakes Train station, upgrade bus infrastructure		•		V	Late 2025	Early 2026	The scop proje inve
3646282	Coomera Connector (Stage 2), Shipper Drive to Yawalpah Road, planning and design		•		Early 2026	-	-	
3459628	Coomera Town Centre, East-west Connectors and M1 interchange, planning		•		Underway	-	-	Safe

fer Roads Sooner Program

e project has a business case, with ope, cost and timing subject to further ject development and site estigations, and consideration.

nding administered by the Queensland construction Authority.

fer Roads Sooner Program

h Risk Roads Initiative

e project has a business case, with ppe, cost and timing subject to further oject development and site estigations, and consideration.

fer Roads, Better Transport Initiative

Investment ID	Project title	AG	QG	Local/ Other	Planning	Procurement	Construction Start	Note
1776744	Currumbin Creek Road and Bienvenue Drive, upgrade intersection	•	•		√	Late 2025	Early 2026	Func Aust
3048531	Currumbin Creek Road and Stewart Road (Currumbin), improve intersection		•		Underway	Mid 2026	2026-27	
3293956	Currumbin Creek Road, culvert replacement, pre-construction		•		V	-	-	This desig subje
3440315	Gold Coast - Springbrook Road, 2024 Disaster Recovery Funding Arrangements reconstruction works	•	•		Underway	Early 2026	2026-27	Func Reco
3545458	Gold Coast Highway (Burleigh Heads), wildlife crossing, pre-construction		•		Underway	-	-	This desig subje
3335959	Goldmine Road Upgrade			•	Underway	-	-	
3048432	Hope Island Road (Oxley Drive) and Sunbird Avenue (Paradise Point), improve intersection		•		Underway	Early 2026	2026-27	
3630404	Hope Island Road, Jabiru Island Bridge upgrade, planning		•		Mid 2025	-	-	
2612579	Kalbar Connection Road (George Street) (Kalbar), improve pedestrian safety		•		V	~	Early 2026	
3439836	Lamington National Park Road, 2024 Disaster Recovery Funding Arrangements reconstruction works	•	•		Underway	Early 2026	2026-27	Func Reco
3049926	Mount Cotton Road and Wuduru Road (Beenleigh), improve intersection		•		V	Late 2025	Early 2026	Safe
3439548	Mount Lindesay Highway (Beaudesert - Border), 2024 Disaster Recovery Funding Arrangements reconstruction works	•	•		Underway	Early 2026	2026-27	Func Reco
1836396	Mount Lindesay Highway (Beaudesert - Border), Palen Creek, improve safety		•		Underway	Mid 2026	2026-27	Safe

nding splits under negotiation with stralian Government.

is project represents planning and sign costs only, with construction cost oject to confirmation.

nding administered by the Queensland construction Authority.

is project represents planning and sign costs only, with construction cost oject to confirmation.

nding administered by the Queensland construction Authority.

er Roads Sooner Program

nding administered by the Queensland construction Authority.

er Roads Sooner Program

Investment ID	Project title	AG	QG	Local/ Other	Planning	Procurement	Construction Start	Note
3515509	Mount Lindesay Highway (Brisbane - Beaudesert) and Millstream Road (Jimboomba), improve intersection		•		Underway	Early 2026	2026-27	Safe
3538514	Mount Lindesay Highway (Brisbane - Beaudesert), Jimboomba to Beaudesert, safety and capacity improvements, planning		•		Underway	-	-	Safe
2262546	Mount Lindesay Highway (Brisbane - Beaudesert), Logan Motorway to Park Ridge Road, planning		•		Underway	-	-	
3516163	Mundoolun Connection Road and Biddaddaba Road (Boyland), improve intersection		•		Underway	2026-27	2026-27	Safe
3048559	Nerang - Broadbeach Road and Labrador - Carrara Road (Ross Street) intersection, upgrade pedestrian facilities		•		Underway	-	-	
3440367	Nerang - Murwillumbah Road, 2024 Disaster Recovery Funding Arrangements reconstruction works	•	•		Underway	Early 2026	2026-27	Func Reco
3113540	Nerang to Broadbeach public transport route, business case		•		Early 2026	-	-	
3050251	Pacific Highway (Pacific Motorway), Main Street overpass (Beenleigh), undertake safety improvements		•		V	√	Late 2025	Safe
3541961	Pacific Motorway, Coomera Springs, install noise barriers		•		Underway	-	-	The stage to fu deve
3541505	Pacific Motorway, Exit 41, install noise barriers		•		Underway	-	-	The stage to fu deve
3654207	Pacific Motorway, Exit 45 (North) Ormeau, design and pre-construction		•		Mid 2026	-	-	

#### er Roads Sooner Program

er Roads, Better Transport Initiative

er Roads Sooner Program

nding administered by the Queensland construction Authority.

er Roads Sooner Program

e project is in the pre-business case ge, with scope, cost and timing subject further planning and business case velopment, and consideration.

e project is in the pre-business case ge, with scope, cost and timing subject further planning and business case velopment, and consideration.

Investment ID	Project title	AG	QG	Local/ Other	Planning	Procurement	Construction Start	Note
1487103	Salisbury to Beaudesert rail line, corridor protection	•	•		Late 2025	-	-	Aust Busi
3516005	Southport - Burleigh Road (Bermuda Street), Q Super Centre access (Mermaid Waters), improve intersection		•		Underway	2026-27	2026-27	Safe
1882808	Southport - Burleigh Road, Clear Island Waters to Burleigh Heads, planning		•		Underway	-	-	
1192281	Southport - Burleigh Road and Markeri Street, upgrade intersection		•		Underway	-	-	Proje furth
3048461	Southport - Burleigh Road and Slayter Avenue, improve intersection		•		Underway	2026-27	2026-27	
3049063	Southport - Nerang Road and Ashmore Road (Ashmore), undertake safety improvements		•		Underway	2026-27	2026-27	Safei
3049817	Southport - Nerang Road, Minnie Street and Anne Street (Southport), improve intersection		•		√	Early 2026	Mid 2026	Safe
2613362	Springwood Connection Road (Wembley Road) and Mayes Avenue, improve intersection		•		V	Late 2025	Early 2026	Safe
2613366	Tallebudgera Creek Road and Old Coach Road, improve intersection		•		Underway	Late 2025	Mid 2026	Safe
3440418	Tamborine - Oxenford Road, 2024 Disaster Recovery Funding Arrangements reconstruction works	•	•		Underway	Mid 2026	2026-27	Func Reco
3135496	Tamborine - Oxenford Road, Regatta Avenue East to Gray Willow Boulevard, improve safety and capacity, planning		•		Mid 2025	-	-	
3515562	Tamborine Mountain Road (Tamborine), undertake safety improvements		•		Underway	Early 2026	2026-27	Safe
3439763	Tamborine Mountain Road, 2024 Disaster Recovery Funding Arrangements reconstruction works	•	•		Underway	Early 2026	2026-27	Func Reco

stralian Government Major Projects siness Case Fund

er Roads Sooner Program

pject scope, cost and timing subject to ther planning.

er Roads Sooner Program

er Roads Sooner Program

er Roads Sooner Program

er Roads Sooner Program

nding administered by the Queensland construction Authority.

er Roads Sooner Program

nding administered by the Queensland construction Authority.

Investment ID	Project title	AG	QG	Local/ Other	Planning	Procurement	Construction Start	Note
3515461	Tugun - Currumbin Road (Stewart Road) (Currumbin), undertake safety improvements		•		Underway	Early 2026	2026-27	Safer
3050176	Waterford - Tamborine Road (Logan Village), undertake safety improvements		•		√	Late 2025	Early 2026	Safer
2688576	Waterford - Tamborine Road, Stegemann Road to Logan Village, planning		•		Underway	-	-	

# Contractually committed investments

AG = Australian Government funding, QG = Queensland Government funding, Local/Other = Local Government or other funding partners.

Investment ID	Project title	AG (\$'000's)	QG (\$'000's)	Local/ Other (\$'000's)	Committed total budget (\$'000's)	Estimated expenditure to 30 June 2025 (\$'000's)	2025-26 (\$'000's)	Post 2025-26 (\$'000's)	Notes
1776678	Coomera Connector (Stage 1), Coomera to Nerang	1,513,000	1,987,000		3,500,000	1,498,181	610,000	1,391,819	Project subject to further negotiation with the Australian Government.
938148	Gold Coast Light Rail (Stage 3), Broadbeach South to Burleigh Heads	395,600	1,043,300	110,100	1,549,000	1,081,292	360,000	107,708	This project is being delivered as a Public Private Partnership. Funding splits under negotiation with Australian Government.
852582	Pacific Motorway, Varsity Lakes (Exit 85) to Tugun (Exit 95) upgrade	750,000	750,000		1,500,000	1,282,082	100,000	117,918	
2316082	New Gold Coast Stations (Pimpama, Hope Island and Merrimac)		500,000		500,000	361,534	138,466		Includes an agreed contribution from Queensland Rail of \$73 million.
B07079	European Train Control System Level 2 upgrades, Beenleigh to Varsity Lakes		339,000		339,000	52,900	166,900	119,200	This project is being delivered by the Department of Transport and Main Roads.
1452806	Cunningham Highway (Ipswich - Warwick), 2020 Disaster Recovery Funding Arrangements reconstruction works	205,650	68,550		274,200	217,542	56,658		Funding administered by the Queensland Reconstruction Authority.

#### tes

#### er Roads Sooner Program

#### er Roads Sooner Program

Investment ID	Project title	AG (\$'000's)	QG (\$'000's)	Local/ Other (\$'000's)	Committed total budget (\$'000's)	Estimated expenditure to 30 June 2025 (\$'000's)	2025-26 (\$'000's)	Post 2025-26 (\$'000's)	Notes
B06695	Queensland Train Manufacturing Program Enabling works		246,900		246,900	30,838	54,926	161,136	The Ormeau Mainline Connection Works and Ormeau Feeder Substation have been merged to form Queensland Train Manufacturing Program Enabling works.
1490266	Loganlea train station relocation	89,380	84,380		173,760	59,617	65,028	49,115	Includes an agreed contribution from Queensland Rail.
1776871	Mount Lindesay Highway (Brisbane - Beaudesert), Johanna Street to South Street (Jimboomba), duplication	63,400	31,600		95,000	26,879	33,121	35,000	
1748742	Gold Coast Light Rail (Stage 4), Burleigh Heads to Coolangatta, planning		15,000	15,000	30,000	10,770	5,300	4,600	Gold Coast City Council contribution includes both financial and in-kind to a total \$30 million planning.
GC6	Spit Masterplan (Southport), northern end of Main Beach, implement spit masterplan (Gold Coast Waterways Authority)		24,236		24,236	15,953	3,057	5,226	This capital value makes up part of the overall \$60 million Spit Master Plan works program being implemented by GCWA and other delivery entities.
709455	Brisbane - Beenleigh Road, Kingston Road and Compton Road, upgrade intersection		21,400		21,400	9,946	10,054	1,400	
1489367	Beaudesert - Beenleigh Road, Milne Street to Tallagandra Road, duplicate to four lanes	10,000	10,000		20,000	8,206	10,794	1,000	The project is in the post- business case stage, with project scope, cost and timing subject to confirmation following market engagement, and consideration. Funding splits under negotiation.
1621576	Gold Coast Light Rail (Stage 3), Broadbeach South to Burleigh Heads, construct cycleway		10,000	10,000	20,000	13,832	6,168		
2023478	Loganlea train station, upgrade park 'n' ride	1,987	15,000		16,987	5,946	6,796	4,245	

Investment ID	Project title	AG (\$'000's)	QG (\$'000's)	Local/ Other (\$'000's)	Committed total budget (\$'000's)	Estimated expenditure to 30 June 2025 (\$'000's)	2025-26 (\$'000's)	Post 2025-26 (\$'000's)	Notes
3006608	Kerry Road (Kerry), realignment, strengthen and widen pavement	5,000		4,601	9,601		5,000		Australian Government Safer Local Roads and Infrastructure Program
3006565	Hinchcliffe Drive (Kooralbyn), replace bridge	5,000		3,097	8,097	2,000	3,000		Australian Government Safer Local Roads and Infrastructure Program
2749642	Stapylton - Jacobs Well Road, Christensen Road to Woolshed Road, planning		4,000		4,000	2,600		1,400	
2613343	Nerang Connection Road (Ferry Street) and Nerang Street, improve intersection		3,582		3,582	1,868	1,292	422	Safer Roads Sooner Program
3333506	Logan bus service growth infrastructure improvements		2,500		2,500	500	700	1,300	
2681768	Beenleigh Connection Road, Main Street, Martens Road, M1 Exit 35, improve roundabout, planning		2,000		2,000	500	1,000	500	
2616650	Bumstead Road and Julie Street, improve intersection	2,000			2,000	490	1,510		Australian Government Black Spot Program
2607288	Hope Island Road, Harbour Quays Drive to Gold Coast Highway intersection, install pedestrian facilities		1,985		1,985	543	942	500	
3049818	Hein Road (Buccan), Section A, undertake safety improvements	1,950			1,950	975	975		Australian Government Black Spot Program
3515012	Mystery Road (Guanaba), undertake safety improvements	1,900			1,900		1,900		Australian Government Black Spot Program
3515011	West Mount Cotton Road (Cornubia), undertake safety improvements	1,850			1,850			1,850	Australian Government Black Spot Program
3049819	Hein Road, The Aspect to Stegemann Road (Buccan), Section B, undertake safety improvements	1,740			1,740	870	870		Australian Government Black Spot Program
3555799	Gold Coast - Springbrook Road, Austinville, upgrade causeway, pre-construction		1,500		1,500	375	375	750	

Investment ID	Project title	AG (\$'000's)	QG (\$'000's)	Local/ Other (\$'000's)	Committed total budget (\$'000's)	Estimated expenditure to 30 June 2025 (\$'000's)	2025-26 (\$'000's)	Post 2025-26 (\$'000's)	Notes
2352560	Pacific Motorway, Exit 45 (North) Ormeau, business case	750	750		1,500		750	750	
3514866	Kooralbyn Road (Laravale), undertake safety improvements	1,495			1,495		500	995	Australian Government Black Spot Program
3049816	Mundoolun Road (Mundoolun), undertake safety improvements	1,480			1,480	740	740		Australian Government Black Spot Program
3518059	Camp Creek Road (Glenapp), upgrade level crossing	1,250			1,250	250	1,000		Australian Government Regional Level Crossing Upgrade Fund
2613152	Springwood Connection Road (Wembley Road) and Ewing Road, improve intersection		1,200		1,200	417	411	373	Safer Roads Sooner Program
2613354	Springwood Connection Road (Wembley Road), Railway Parade and Jacaranda Avenue, improve intersection		1,200		1,200	454	382	364	Safer Roads Sooner Program
3515041	Kokoda Street and York Street intersection (Beenleigh), improve intersection	1,080			1,080		20	1,060	Australian Government Black Spot Program
2613242	Gold Coast - Springbrook Road (Railway Street), Mudgeeraba, install pedestrian facilities		1,000		1,000	163	737	100	

South Coast

2025–26 FY total investment: \$2 billion

2026–27 FY total investment: \$1.5 billion

2027–28 to 2028–29 FY total investment: \$1.3 billion

South Coast total investment over four years (2025–26 to 2028–29): \$4.8 billion <sup>5</sup>

