

# Leekes Creek Estuary and Adjacent Inshore Waters

**Habitat Assessment** 

Prepared for:

Department of National Parks, Sport and Racing

frc environmental

PO Box 2363, Wellington Point QLD 4160 Telephone: + 61 3286 3850 Facsimile: + 61 3821 7936

frc reference: 140803\_V1



#### **Document Control Summary**

Project No .:	140803_V1
Status:	Final Report
Project Director:	John Thorogood
Project Manager	: Craig Chargulaf
Title:	Leekes Creek Estuary and Adjacent Inshore Waters: Habitat Assessment
Project Team:	C. Chargulaf, T. Probst, J. Thorogood
Client:	Department of National Parks, Sport and Racing
Client Contact:	Rochelle Jupp
Date:	1 June 2015
Edition:	140803_V1Riii
Checked by:	John Thorogood
Issued by:	Craig Chargulaf

**Distribution Record** 

Department of National Parks, Sport and Racing:

as .pdf and Word .docx

This work is copyright.

A person using frc environmental documents or data accepts the risk of:

- 1 Using the documents or data in electronic form without requesting and checking them for accuracy against the original signed hard copy version; and
- 2 Using the documents or data for any purpose not agreed to in writing by frc environmental.

## Contents

Sum	mary		i
1	Intro	duction and Objectives	1
2	Meth	nods	2
	2.1	Habitat, Benthic Communities and Fishes	2
	2.2	Sediment	3
3	Resu	ults	5
	3.1	Half Tide Rocks	5
	3.2	Passage Rocks	7
	3.3	Leekes Point	10
	3.4	Little Peninsula	12
	3.5	Big Peninsula	14
	3.6	Sediment Quality	17
4	Con	clusions	18
	4.1	Habitat and Fishes	18
	4.2	Sediment Quality	19
	4.3	Assessment of Inclusion in Fish Habitat Area	19
5	Refe	rences	21

Appendix A Sediment Quality Results

# Tables

Table 2.1	Survey dates, tidal heights and times.	2
Table 3.1	Fish recorded at Half Tide Rocks.	6
Table 3.2	Fish species recorded at Passage Rocks.	9
Table 3.3	Fish species recorded at Leekes Point.	11
Table 3.4	Fish species recorded at Little Peninsula.	13
Table 3.5	Fish species recorded at Big Peninsula.	16

# Figures

Figure 3.1	Percent cover of benthic community ( $\pm$ SE) at Half Tide Rocks.	5
Figure 3.2	Turf algae on coral rubble with some hard and soft coral.	6
Figure 3.3	Schooling anthias around a rocky outcrop at Half Tide Rocks.	7
Figure 3.4	Percent cover of benthic community (± SE) at Passage Rocks.	8
Figure 3.5	Acropora spp. and turf algae on the upper reef at Passage Rocks.	8
Figure 3.6	Percent cover of benthic community (± SE) at Leekes Point.	10
Figure 3.7	Percent cover of benthic community $(\pm SE)$ at Little Peninsula.	12
Figure 3.8	Percent cover of benthic community (± SE) at Big Peninsula.	14
Figure 3.9	Coral rubble and encrusting coral at Big Peninsula.	15
Figure 3.10	Bleaching of Acropora spp. at Big Peninsula.	15

# Maps

Map 1 Sites surveyed.

## Summary

This report describes the habitat values and fish communities of the Leekes Creek estuary and adjacent inshore waters (Great Keppel Island, and compliments the initial Fisheries Resource Assessments (FRA) of the Leekes Creek estuary (frc environmental 2014). The study is commissioned by Queensland Parks and Wildlife Services as part of the central Queensland declared Fish Habitat Area (FHA) investigations program, funded by the Gladstone Ports Corporation's (GPC) marine fish habitat offsets program. The program is currently assessing the fisheries values of sections of the Leekes Creek area, Great Keppel Island, to support the possible inclusion of these areas into the FHA network. Further funding provided by GPC through their Biodiversity Offsets Strategy, developed to provide for the long-term conservation of threatened and migratory species, including their habitats, has enabled enhancement of the program through further research, such as this study, of areas proposed for Fish Habitat Area declaration.

At each of 5 locations (Half tide Rocks, Passage Rocks, Northern Leeks Creek, Little Peninsula, and Big Peninsula) timed swims were used as the basis for data collection. Photographs were also taken to support the description of corals and other taxa. Coral Point Count was used to analyse representative photographs for cover. Sediment samples were collected from 3 locations.

At each location, hard corals made up 30 - 40% of cover, and soft corals 2 - 27% of cover of the upper reef slope and platform. Hard coral communities were dominated by branching *Acropora* spp. Minor coral bleaching was observed at Big Peninsula and Passage Rocks.

Large amounts of coral rubble are likely to be attributable to Cyclone Marcia in February 2015.

The most abundant fish species observed were the yellow and barrier reef chromis (*Chromis analis* and *Chromis nitida* respectively), sergeant major, *Abudefduf vaigiensis* and the big-scaled scalyfin, *Parma oligolepis;* wrasses *Halichoeres* sp. and *Thalassoma lunare*; surgeonfish, *Acanthurus* sp.; and reef cod *Epinephelus tauvina* - all species common within the region. Fish recorded were of recreational, commercial and indigenous importance to the area.

At each location, sediments are essentially fine silty sands. For all sites, the concentration of all metals analysed was significantly below the National Assessment Guidelines for Dredging (2009) and ANZECC trigger values. Pesticides were present at levels below the laboratory's Limit of Reporting (thus below the NAGD Screening limits were available). Neither NAGD or ANZECC provide guidelines for nutrients in sediment.

The inshore reefs adjacent to Leekes Creek are likely to contribute to the seascape mosaic of habits critical to the life-cycle of many of the fish species recorded in this survey, and also provide foraging grounds and refuge during low tide, when access to the creek is restricted. Overall, based on the snap-shot survey of benthic habitat and fish, the five sites surveyed would be valuable additions to the proposed Leekes Creek FHA.

## 1 Introduction and Objectives

This report describes the habitat values and fish communities in the vicinity of Leekes Creek and adjacent inshore waters as part of the declared Fish Habitat Area Investigations Program, Central Queensland (DNPRSR 2015). The study is commissioned by Queensland Parks and Wildlife Services as part of the central Queensland declared Fish Habitat Area (FHA) investigations program, funded by the Gladstone Ports Corporation's (GPC) marine fish habitat offsets program. The program is currently assessing the fisheries values of sections of the Leekes Creek area, Great Keppel Island, to support the possible inclusion of these areas into the FHA network. Further funding provided by GPC through their Biodiversity Offsets Strategy, developed to provide for the long-term conservation of threatened and migratory species, including their habitats, has enabled enhancement of the program through further research, such as this study, of areas proposed for FHA declaration.

This study compliments the initial Fisheries Resource Assessments (FRA) of the Leekes Creek estuary (frc environmental 2014) as well as the seasonal Fisheries Resource Assessments (frc environmental 2015). The study was established to inform the expansion of the proposed Fish Habitat Area to include areas of critical habitat adjacent (and ecologically linked) to the initial area of interest.

Leekes Creek is on Great Keppel Island (23.17°S, 150.955°E) (Table 2.1). The island covers an approximate area of 14.5 km<sup>2</sup>, is within the Great Barrier Reef World Heritage Area, 15 kilometres off the mainland coast. Great Keppel Island experiences a tidal range of approximately 4.0 metres. Leekes Creek is lined with mangrove communities and the channels drain at low tide, with small pools of water remaining. Above tidal waters, the Leekes Creek area has been identified as significant habitat for terrestrial flora and fauna (Chenoweth EPLA 2011).

The objective of this study was to provide a broad-based, 'snap-shot' description of the benthic habitat, and floral and faunal communities, in the vicinity of Leekes Creek and a number of nearby locations: Half Tide Rocks, Passage Rocks, Leekes Point, Little Peninsula, and Big Peninsula. Sediment samples were also collected throughout to provide a broad analysis of sediment quality in the area.

### 2 Methods

#### 2.1 Habitat, Benthic Communities and Fishes

On-site surveys were undertaken on 4 May 2015 and sediment was collected on 6 May 2015. The weather was fine and sunny with light winds (<5 knots) in the afternoons. Spring tides contributed to a tidal range of 0.70 to 4.10 m (Table 2.1).

Tide	4 May 2015		6 May 2015	
	Time	Height (m)	Time	Height (m)
low	0317	0.94	0431	1.00
high	0902	3.86	1026	3.50
low	1505	0.74	1618	0.90
high	2127	4.32	2247	4.10

Table 2.1Survey dates, tidal heights and times.

At each of the 5 locations (Map 2.1), timed swims were used as the basis for data collection (Wen et al. 2012). Two scientists on snorkel spent approximately 45 minutes haphazardly exploring each site, taking between 30 to 40 photographs of the benthic habitat (frame size approx. 400 x 400 mm), and counts of fishes. Photographs were also taken to support the description of corals and other taxa (e.g. algae, poriferas, cnidarians).

In the laboratory, 20 photographs were selected randomly for analysis. The percent cover of algae and sessile invertebrates (e.g. barnacles and mussels) was assessed in each photograph (quadrat) using Coral Point Count software (Kohler and Gill 2006). Each quadrat was divided into a 5x5 grid, and two points randomly allocated to each grid. The categories used were:

- · hard coral
- soft coral
- · macroalgae
- turf algae on coral rubble
- · turf algae on rock surface
- · coralline algae

- · zoanthid
- · sponge
- · ascidian
- rocky substrate
- · coral rubble
- · bare sand, and
- · other.

The points were used to calculate the percent cover of the habitat type encountered (Edgar & Barrett 1997).

During the timed swims, scientist also assessed coral health looking for signs of coral disease (e.g. bleaching or black band disease). Evidence of coral disease was determined by common visual signs:

- · coral bleaching whitening of corals (Brown 1997)
- black band disease a consolidated bacterial mat (usually black) migrating from top to bottom that prefers massive corals and leaves behind dead skeletal surfaces (Frias-Lopez et al. 2003)
- white band disease common on branching corals starting at the base moving outwards (Ritchie & Smith 1998)
- white syndrome advancing tissue lesions that can result in total coral mortality (Sussman et al. 2008), and
- brown band disease distinct brown zone of coral derived from ciliates on the surface (Bourne et al. 2007).

#### 2.2 Sediment

Sediment samples were collected from 3 locations (site 1, site 2 and site 3) (Map 2.1) using a van Veen grab. At each site a representative sample of approximately 200 g of sediment was retained for particle size distribution (PSD), metals, pesticides, total organic carbon (TOC), and nutrient analyses in accordance with Buchanan (1984) and Greiser and Faubel (1988). Samples were refrigerated until being transported within recommended holding times to the NATA accredited laboratory (Symbio Alliance) for analysis. All site coordinates were recorded using a GPS.



Big Peninsula



23.155° S 23.15° S

23.16° S

23.165° S

23.17° S

23.175° S



### 3 Results

#### 3.1 Half Tide Rocks

#### **Habitat and Benthic Communities**

Half Tide Rocks is a shallow, rocky reef (up to 12 m depth) with surrounding sand and silt lying to the North of Great Keppel Island. The upper reef slope is dominated by hard corals (predominantly branching *Acropora* colonies), soft corals and turf algae on coral rubble (Figure 3.1 and Figure 3.2). On the lower reef slope hard corals (predominantly massive forms), soft corals, algae, sand and coral rubble comprise the benthic communities and benthic structure. No coral disease was noted at this site.

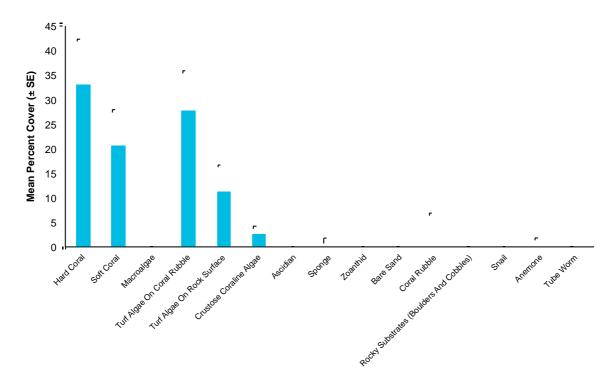


Figure 3.1 Percent cover of benthic community (± SE) at Half Tide Rocks.

Turf algae on coral rubble with some hard and soft coral.



#### Fish

Fish communities were represented by reef fish commonly found on the Great Barrier Reef (Table 3.1). Fish were dominated by large schools of Barrier Reef chromis and anthias (Figure 3.3).

Family	Species Name	Common Name
Anthiinae	Pseudanthias sp.	anthias
Apogonidae	Apogon sp.	cardinal fish
Blenniidae	Salarias fasciatus	jewelled blenny
Chaetodontidae	Chaetodon sp.	butterfly fish
Labridae	Halichoeres sp.	wrasse
	Thalassoma lunare	moon wrasse
	Halichoeres margaritaceus	pink-belly wrasse
Pomacentridae	Abudefduf vaigiensis	sergeant major
	Amphiprion chrysopterus	tomato anemone fish
	Chromis nitida	Barrier Reef chromis
	Parma oligolepis	big scaled scaly fin
Scaridae	Scarus frontalis	reef crest parrotfish
	Scarus sp.	parrotfish

Table 3.1 Fish recorded at Half Tide Rocks.

Family	Species Name	Common Name
Serranidae	Epinephelus tauvina	reef cod
Sparidae	Acanthopagrus australis	yellowfin bream
Tetraodontidae	Arothron manilensis	striped puffer
Tripterygiidae	Helcogramma sp.	bigmouth triple fin

Schooling anthias around a rocky outcrop at Half Tide Rocks.



#### 3.2 Passage Rocks

#### **Habitat and Benthic Communities**

Passage Rocks is an elongate reef in 6 - 9 m of water, to the west of Great Keppel Island. The location is subject to strong currents and characterised by two main groups of rocks surrounded by sand. The upper reef is dominated by hard corals, whilst the lower reef is dominated by hard corals, and turf algae on coral rubble and rock surfaces (Figure 3.4). Hard corals on the upper reef were dominated by branching forms, predominantly *Acropora* spp. (Figure 3.5). Minor coral disease was noted with some coral bleaching occurring of *Acropora*.

In previous surveys of Passage Rocks, there was a higher mean percent cover of macroalgae (between 30 and 65%); however, the mean percent cover of hard corals and turf algae was relatively similar (frc environmental 2012).

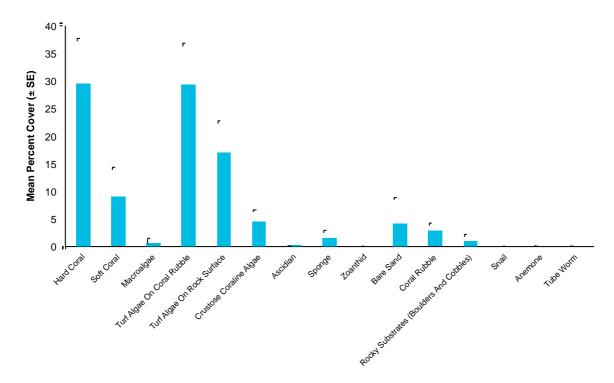


Figure 3.4 Percent cover of benthic community (± SE) at Passage Rocks.

Acropora spp. and turf algae on the upper reef at Passage Rocks.



#### Fish

Fish communities were represented by reef fish commonly found on the Great Barrier Reef (Table 3.2). Fish were sparse and dominated by a few individuals from each species.

Family	Species Name	Common Name	
Apogonidae	Apogon sp.	cardinal fish	
Dasyatidae	Dasyatis kuhlii	blue-spotted stingray	
Labridae	Halichoeres sp.	wrasse	
Monocanthidae	Amanses scopas	brush-sided leatherjacket	
Pomacanthidae	Chaetodontoplus meredithi	Queensland yellowtail angelfish	
Pomacentridae	Abudefduf vaigiensis	sergeant major	
	Chromis analis	yellow chromis	
	Chromis nitida	Barrier Reef chromis	
	Parma oligolepis	big scaled scaly fin	
Scaridae	Scarus sp.	parrotfish	
Serranidae	Epinephelus tauvina	reef cod	
	Diploprion bifasciatum	yellow emperor	
Siganidae	Siganus lineatus	golden-lined spinefoot	
Sphyraenidae	Sphyraena flavicauda	yellowtail barracuda	
Tripterygiidae	Helcogramma sp.	bigmouth triple fin	

Table 3.2Fish species recorded at Passage Rocks.

#### 3.3 Leekes Point

#### **Habitat and Benthic Communities**

Leekes Point is at the headland adjoining the Leekes Creek inlet. The area is characterised by strong tidal runs from the creek. A large amount of coral rubble was noted in the deeper sections of the site. Leekes Point was dominated by turf algae on rock surfaces and soft corals (Figure 3.6). Of the five sites surveyed, this site had the greatest observed proportion of soft corals. No coral disease was noted at this site.

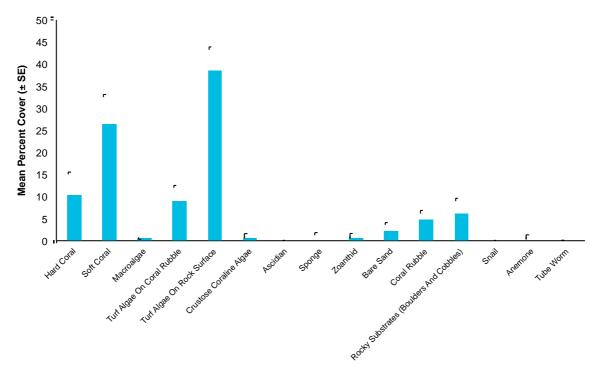


Figure 3.6 Percent cover of benthic community (± SE) at Leekes Point.

#### Fish

Fish communities were represented by reef fish commonly found on the Great Barrier Reef (Table 3.3). Small schools (5–10 individuals) of wrasse dominated the community.

Family	Species Name	Common Name
Acanthuridae	Acanthurus sp.	surgeonfish
Apogonidae	Apogon sp.	cardinal fish
Balistidae	Balistidae	triggerfish
Blenniidae	Salarias fasciatus	jewelled blenny
Carangidae	Gnathanodon speciosus	golden trevally
Cetorhinidae	Orectolobus sp.	wobbegong
Dasyatidae,	Dasyatis sp.	stingray
Gerreidae	Gerres oyena	silver biddy
Labridae	Halichoeres sp.	wrasse
	Thalassoma lunare	moon wrasse
Malacanthidae	Malacanthus latovittatus	blue blanquillo
Mullidae	Upeneus tragula	freckled goatfish
Pomacentridae	Abudefduf vaigiensis	sergeant major
	Chromis analis	yellow chromis
	Chromis nitida	Barrier Reef chromis
	Parma oligolepis	big scaled scaly fin
Serranidae	Diploprion bifasciatum	yellow emperor
Siganidae	Siganus lineatus	golden-lined spinefoot
Sparidae	Acanthopagrus australis	yellowfin bream

Table 3.3Fish species recorded at Leekes Point.

#### 3.4 Little Peninsula

#### Habitat and Benthic Community

Little Peninsula is on the western shore of Great Keppel Island, at the northern end of Svendsons Beach. Shallow fringing reefs slope down to sand at approximately 5 m. The reef was mainly composed of hard corals (*Acropora* sp.) and rocky substrates in the shallower areas and a mixture of corals (hard and soft), turf algae and rocky substrates in the deeper areas (Figure 3.7). No coral disease was noted at this site.

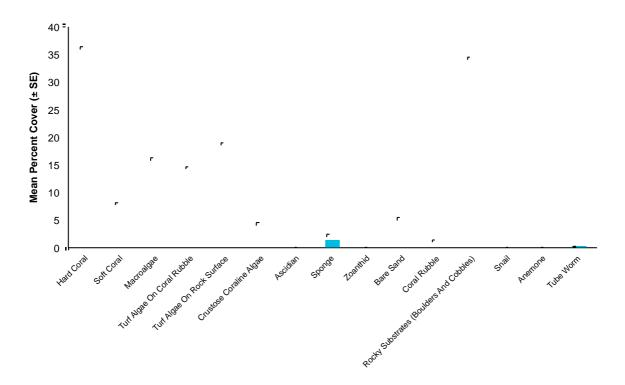


Figure 3.7 Percent cover of benthic community (± SE) at Little Peninsula.

### Fish

Fish communities were represented by reef fish commonly found on the Great Barrier Reef (Table 3.4). Fish were sparse and the community was dominated by a few individuals from each species.

Family	Species Name	Common Name
Acanthuridae	Acanthurus sp.	surgeonfish
Gerreidae	Gerres oyena	silver biddy
Kyphosidae	Microcanthus strigatus	stripey
Labridae	Choerodon jordani	Jordan's tusk fish
	Halichoeres sp.	wrasse
Lutjanidae	Lutjanus russelli	Moses' perch
	Thalassoma lunare	moon wrasse
Mullidae	Upeneus tragula	freckled goatfish
Pomacentridae	Abudefduf vaigiensis	sergeant major
	Chromis analis	yellow chromis
	Chromis nitida	Barrier Reef chromis
	Parma oligolepis	big scaled scaly fin
Serranidae	Epinephelus tauvina	reef cod
Sparidae	Acanthopagrus australis	yellowfin bream

Table 3.4Fish species recorded at Little Peninsula.

#### 3.5 Big Peninsula

#### **Habitat and Benthic Communities**

Big Peninsula is on the western side of the headland at the northern end of the island. The location is surrounded by sharply sloping, extensive fringing reefs on the eastern side, and a shallower, 3 m deep platform on the western side, sloping to sand at approximately 12 m. The upper reef was dominated by coral rubble and rocky substrates with some robust encrusting corals, which was likely due to the shallow water and exposure to wave action (Figure 3.8 and Figure 3.9). The deeper areas were dominated by *Acropora* spp. communities. There was minor evidence of coral disease at this site, with some *Acropora* showing signs of recent coral bleaching (Figure 3.10).

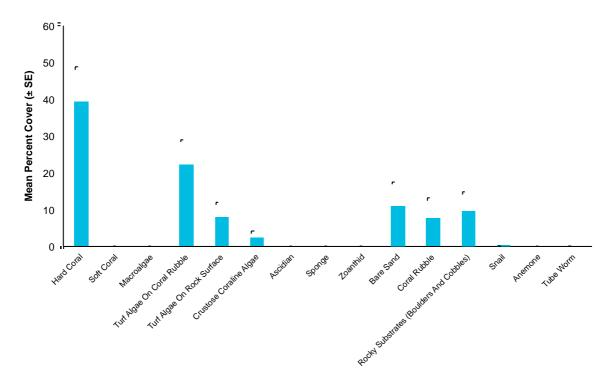


Figure 3.8 Percent cover of benthic community (± SE) at Big Peninsula.

Coral rubble and encrusting coral at Big Peninsula.



Figure 3.10

Bleaching of *Acropora* spp. at Big Peninsula.



#### Fish

Fish communities were represented by reef fish commonly found on the Great Barrier Reef (Table 3.5). There were large schools of yellow chromis and Barrier Reef chromis living amongst the branching coral and several schools of double bar and golden lined spinefoot were swimming throughout the area. This site had the highest relative abundance of fish, which was likely due to the higher mean percent cover of hard corals.

Family	Species Name	Common Name
Acanthuridae	Acanthurus sp.	surgeonfish
Blenniidae	Atrosalarias fuscus	brown coral blenny
Chaetodontidae	Chaetodon sp.	butterfly fish
Gobiidae	Istigobius decoratus	decorated goby
Labridae	Halichoeres chrysus	golden wrasse
	Halichoeres margaritaceus	pink-belly wrasse
	Labroides dimidiatus	cleaner wrasse
	Thalassoma lunare	moon wrasse
Pinguipedidae	Parapercis cylindrica	sharp nose sand perch
Pomacentridae	Abudefduf vaigiensis	sergeant major
	Chromis analis	yellow chromis
	Chromis nitida	Barrier Reef chromis
	Chrysiptera glauca	grey damsel
	Pomacentrus amboinensis	neon damsel
Serranidae	Diploprion bifasciatum	yellow emperor
	Epinephelus tauvina	reef cod
	Plectropomus leopardus	coral trout
Siganidae	Siganus doliatus	double bar spinefoot
	Siganus lineatus	golden-lined spinefoot

Table 3.5Fish species recorded at Big Peninsula.

#### 3.6 Sediment Quality

At each site, the sediment particle size distribution was dominated by fine sands (Appendix A).

The concentration of all metals was below the National Assessment Guidelines for Dredging (NAGD) (2009) and ANZECC & ARMCANZ Interim Sediment Quality Guidelines low trigger values, where available, at each site. Total petroleum hydrocarbons and pesticides were below the laboratory's Limit of Reporting (thus below the NAGD Screening limits were available) (Appendix A). Neither NAGD or ANZECC & ARMCANZ provide guidelines for nutrients in sediment; however, the concentration of nutrients was relatively low throughout.

Overall, the sediments analysed from the Leekes Creek estuary and adjacent coastal waters are essentially uncontaminated.

## 4 Conclusions

### 4.1 Habitat and Fishes

#### Half Tide Rocks

The benthic community mostly comprised hard and soft corals, and turf algae that supported a variety of fish. There were signs of structural damage from the recent tropical cyclone; however, no coral diseases were observed. Fish recorded included species of recreational, commercial and indigenous importance to the area.

#### Passage Rocks

The benthic community mostly comprised hard corals and turf algae on coral rubble and rocky surfaces. The corals showed minor evidence of coral disease (i.e. coral bleaching). The cover of macroalgae was lower than previously recorded at this site, which was likely due to the recent tropical cyclone passing through the area. Fish recorded included species of recreational, commercial and indigenous importance to the area. This site was also in close proximity to the Great Barrier Reef Marine Park green zone around Middle Island and would provide connectivity for fish between Middle Island and the Leekes Creek estuary and adjacent bays.

#### Leekes Point

The benthic communities mostly comprised soft corals and turf algae on rocky surfaces, with a variety of other habitat types (e.g. macroalgae and turf algae). There were no sign of coral disease. Fish recorded included species of recreational, commercial and indigenous importance to the area.

#### Little Peninsula

The benthic communities mostly comprised hard corals and rocky substrates, and there were no sign of coral disease. Fish recorded included species of recreational, commercial and indigenous importance to the area.

#### **Big Peninsula**

The benthic communities comprised a variety of habitats, including hard coral, turf algae, coral rubble and rocky substrates. There were signs of coral bleaching on *Acropora*; however, this was only observed on a few branches and was not widespread over the

area. Fish recorded included species of recreational, commercial and indigenous importance to the area.

#### 4.2 Sediment Quality

Overall, the sediments analysed from the Leekes Creek estuary and adjacent coastal waters are essentially uncontaminated. There was no evidence that run-off from the Fitzroy River were having an impact on the sediment.

#### 4.3 Assessment of Inclusion in Fish Habitat Area

This broad-based survey of habitat in the vicinity of Leekes Creek and adjacent coastal waters confirms the results of earlier studies (Jones et al. 2011a): both hard and soft corals are abundant and hard coral communities are dominated both in terms of percent cover and species richness, by branching forms (*Acropora* spp). Throughout the Keppel Islands, fast-growing, branching *Acropora* corals grow on relatively low relief fringing reef slopes and flats and provide much of the reefs' structural complexity (Diaz-Pulido et al. 2009).

The significant quantity of coral rubble observed in this survey, particularly at sites with higher wave exposure, are likely to reflect the effects of Cyclone Marcia (February 2015). Cyclones are among the most severe physical disturbances to affect coral reefs (Harmelin-Vivien 1994; Lugo-Fernandez & Gravios 2010) and similar local events have been previously recorded (van Woesik & DeVantier 1995; Bostok et al. 2006). Flooding and the change in water quality has contributed to the decline in coral reef condition in the region in 2010, 2011, 2012, and 2013 (Jones et al. 2011b; Thompson et al. 2013). Exposure to low salinity flood waters in 2011 caused a marked reduction in coral cover and juvenile density down to at least two metres depth on reefs inshore of Great Keppel Island (Thompson et al. 2013). Significant loads of suspended sediment and particulate nutrients are similarly discharged in high flow events from erosion and dissolved nutrients from urban and rural areas within the catchment (Devlin et al. 2012).

A decrease in coral cover (as may result from cyclonic weather) can have a direct, negative impact on fish communities (Williamson et al. 2014). Minor coral bleaching was recorded at Passage Rocks and at Big Peninsula, while there was no evidence of bleaching or other diseases at the other three sites. Marine reserves can make a

significant contribution to the replenishment of impacted populations on reefs both within and adjacent to the reserves (Emslie et al. 2015).

From this survey the most abundant fish species observed were the yellow and Barrier Reef chromis (*Chromis analis* and *Chromis nitida* respectively) and wrasses (*Halichoeres* sp. and *Thalassoma lunare*). The most widespread species were the yellow and Barrier Reef chromis, wrasses, sergeant majors (*Abudefduf vaigiensis*), big-scaled scalyfin (*Parma oligolepis*) and surgeonfish (*Acanthurus* sp.), being recorded at most sites. Large carnivorous fish species (e.g. reef cod (*Epinephelus tauvina*) and coral trout (*Plectropomus leopardus*)), were uncommon. Overall, the species recorded were all typical of the region (DAF 2013).

Several species recorded from the five sites have also been recorded in Leekes Creek (frc environmental 2014; 2015). Species recorded in this snap-shot assessment and previously in Leekes Creek were the:

- · barracuda
- · blue-spotted stingray
- · golden trevally
- · Moses perch
- · spinefoot
- silver biddy, and
- · yellowfin bream.

The inshore reefs adjacent to Leekes Creek contribute to the sea-scape mosaic of habitats critical to the life-cycle of many of the species recorded in this survey, as well as providing foraging grounds and refuge during low tide, when access to the creek is restricted. Overall, based on the snap-shot survey of benthic habitat and fish, the five sites surveyed would be valuable additions to the proposed Leekes Creek FHA.

#### 5 References

- Bostok, H., Ryan, D., Brooke, B., Skene, D., Hancock, G. & Pietsch, T., 2006, *Holocene* evolution and modern sediment accumulation on a tropical macro-tidal coast -*Keppel Bay, central Queensland, Australia*, CRC for Coastal Zone, Estuary and Waterway Management, Indooroopilly, Brisbane.
- Bourne, D.G., Boyett, H.V., Henderson, N.E., Muirhead, A. & Willis, B.L., 2007, 'Identification of ciliate (Oligohymenophorea: Scuticociliatia) associated with Brown Band Disease on corals of the Great Barrier Reef', *Applied and Environmental Microbiology* 74: 883-888.
- Brown, B.E., 1997, 'Coral bleaching: causes and consequences', *Coral Reefs* 16: 129-138.
- Buchanan, J.B., 1984, 'Sediment analysis', In: Methods for the study of marine benthos, Holme, N. A. & McIntyre, A. D. (Eds.), Blackwell Scientific Publications, Oxford, pp. 41-65.
- Chenoweth EPLA, 2011, Great Keppel Island Environmental Impact Statement Flora and Fauna Technical Report, report prepared for Tower Holdings.
- DAF, 2013, *Reef fish web guide*, https://<u>http://www.daf.qld.gov.au/fisheries/species-identification/reef-fish</u>, accessed May 2015.
- Devlin, M.J., McKinna, L.W., Alvarez-Romero, J.G., Petus, C., Abott, P., Harkness, P. & Brodie, J., 2012, 'Mapping the pollutants in surface riverine flood plume waters in the Great Barrier Reef, Australia', *Marine Pollution Bulletin* 65: 224-235.
- DEWHA, 2009. *National Assessment Guidelines for Dredging (NAGD)*. Department of Environment, Water, Heritage and the Arts, Canberra.
- Diaz-Pulido, G., McCook, L.J., Dove, S., Berkelmans, R., Roff, G., Kline, D.I., Weeks, S., Evans, R.D., Williamson, D.H. & Hoegh-Guldberg, O., 2009, 'Doom and boom on a resilient reef: climate change, algal overgrowth and coral recovery', *PLoS ONE* 4: e5239.
- DNPRSR, 2015, Declared Fish Habitat Area Investigations Program Central Queensland, <u>http://www.nprsr.qld.gov.au/managing/habitat-areas/investigationsprogram-cq.html</u>, accessed May 2015.

- Edgar, G.J. & Barrett, N.S., 1997, 'Short term monitoring of biotic change in Tasmanian marine reserves', *Journal of Experimental Marine Biology and Ecology* 213: 261-279.
- Emslie, M.J., Logan, M., Williamson, D.H., Ayling, A.M., MacNeil, M.A., Ceccarelli, D., Cheal, A.J., Evans, R.D., Johns, K.A., Jonker, M.J., Miller, I.R., Osborne, K., Russ, G.R. & Sweatman, H.P.A., 2015, 'Expectations and Outcomes of Reserve Network Performance following Re-zoning of the Great Barrier Reef Marine Park', *Current Biology* 25: 983-992.
- frc environmental, 2012, *Great Keppel Island Resort Revitalisation EIS: Aquatic Ecology*, report prepared for Tower Holdings Pty Ltd.
- frc environmental, 2014, *Leekes Creek Estuary Fish Survey and Seagrass Assessment*, report prepared for Department of National Parks, Recreation, Sport and Racing.
- frc environmental, 2015, Leekes Creek Estuary Seasonal Fish Surveys and Seagrass Assessment, report prepared for Department of National Parks, Sport and Racing.
- Frias-Lopez, J., Bonheyo, G.T., Jin, Q. & Fouke, B.W., 2003, 'Cyanobacteria associated with coral black band disease in Caribbean and Indo-Pacific reefs', *Applied and Environmental Microbiology* 69: 2409-2413.
- Greiser, N. & Faubel, A., 1988, 'Biotic factors', In: *Introduction to the study of meiofauna*, Higgins, R. & Thiel, H. (Eds.), Smithsonian Institution Press, Washington, D.C., pp. 79-114.
- Harmelin-Vivien, M.L., 1994, 'The effects of storms and cyclones on coral reefs: a review', *Journal of Coastal Research* 12: 211-231.
- Jones, A.M., Berkelmans, R. & Houston, W., 2011a, 'Species richness and community structure on a high latitude reef: Implications for conservation and management', *diversity* 3: 329-355.
- Jones, A.M., Berkelmans, R. & Houston, W., 2011b, 'Species Richness and Community Structure on a High Latitude Reef: Implications for Conservation and Management', *Diversity* 3: 329-355.
- Lugo-Fernandez, A. & Gravios, M., 2010, 'Understanding impacts of tropical storms and hurricanes on submerged bank reefs and coral communities in the northwestern Gulf of Mexico', *Continental Shelf Research* 30: 1226-1240.

- Ritchie, K.B. & Smith, G.W., 1998, 'Type II White-band disease', *Revista de Biologia Tropical* 46: 199-203.
- Sussman, M., Willis, B.L., Victor, S. & Bourne, D.G., 2008, Coral pathogens identified for white syndrome (WS) epizootics in the Indo-Pacific, PLoS ONE.
- Thompson, A., Schaffekle, B., Logan, M., Costello, P., Davidson, J., Doyle, J., Furnas, M., Gunn, K., Liddy, M., Skuza, M., Uthicke, S., Wright, M. & Zagorskis, I., 2013. Inshore Water Quality and Coral Reef Monitoring Annual Report of AIMS Activities 2012 to 2013. Australian Institute of Marine Science, Townsville.
- van Woesik, R. & DeVantier, L.M., 1995, 'Effects of Cyclone 'Joy' on nearshore coral communities of the Great Barrier Reef', *Marine Ecology Progress Series* 128: 261-270.
- Wen, C.K.C., Pratchett, M.S., Almany, G.R. & Jones, G.P., 2012, 'Patterns of recruitment and microhabitat associations for three predatory coral reef fishes on the southern Great Barrier Reef, Australia', *Coral Reefs* 32: 389-398.
- Williamson, D.H., Ceccarelli, D.M., Evans, R.D., Jones, G.P. & Russ, G.R., 2014, 'Habitat dynamics, marine reserve status, and the decline and recovery of coral reef fish communities', *Ecology and Evolution* 4: 337-354.

Parameter	Units	ANZEC & ARMCANZ ISQG-low Trigger Value	Site 1	Site 2	Site 3
Particle Size Distr	ibution				
gravel	%w/w	-	1	0	3
sand	%w/w	-	94	96	95
silt/clay	%w/w	_	5	4	2
Total Petroleum H	ydrocarbo	n			
C10–C16 fraction	mg/kg	_	<50	<50	<50
C16–C34 fraction	mg/kg	_	<100	<100	<100
C34–C40 fraction	mg/kg	-	<100	<100	<100
Nutrients					
ammonium	mg/kg	-	1.4	0.74	0.66
nitrate	mg/kg	-	0.54	0.58	<0.50
total nitrogen	mg/kg	_	<40	<40	<40
total phosphorous	mg/kg	-	15	20	14
organic carbon	%w/w	-	<0.15	0.37	<0.15
Pesticides	mg/kg	-	*	*	*
Metals and Metallo	oids				
antimony	mg/kg	2	<1	<1	<1
arsenic	mg/kg	20	1.4	1.6	2.4
cadmium	mg/kg	1.5	<0.5	<0.5	<0.5
chromium	mg/kg	80	4.3	4.5	5.2
cobalt	mg/kg	_	0.6	0.7	0.9
copper	mg/kg	65	1.7	2.1	1.3
lead	mg/kg	50	<1	1	<1
manganese	mg/kg	_	52.4	42.2	83.3
mercury	mg/kg	0.15	<0.5	<0.5	<0.5
molybdenum	mg/kg	_	<0.5	<0.5	<0.5

# Appendix A Sediment Quality Results

Parameter	Units	ANZEC & ARMCANZ ISQG-low Trigger Value	Site 1	Site 2	Site 3
nickel	mg/kg	21	1.1	1.1	1.1
selenium	mg/kg	_	<1	<1	<1
tin	mg/kg	_	<1	<1	<1
silver	mg/kg	1	<1	<1	<1
zinc	mg/kg	200	<5	<5	<5

\* all pesticides below laboratory limits of reporting